





#### **Meeting Agenda**

- 1. Introductions
- 2. Feedback from Public Open House Workshops
- 3. Network Recommendations & Options
- 4. Potential Priority Projects
- 5. Next Steps





### Feedback from Public Open House Workshops





## Public Input Wanted!

## Future Bicycle Infrastructure to be Determined



828.884.3205

http://planning.
transylvaniacounty.org/

## Drop-In Sessions will be held:

- June 26<sup>th</sup> 6:30-8:30
   Little River
   Community Center,
- June 28<sup>th</sup> 4:30-6:30 Rosman Town Hall,
- July 9<sup>th</sup> 4:30-6:30
   Rogow Room of the
   Transylvania Library,
- July 16<sup>th</sup> 4:30-6:30, Cedar Mountain Community Center

Transylvania County Planning and Community Development is working with Alta Planning and Design to develop a Comprehensive Bicycle Plan for the County



#### ENTRANCE/



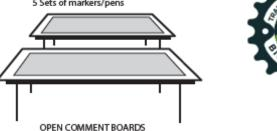


PROJECT INTRO/EXISTING 3 Easels

CONDITIONS BOARDS 3 24x36 Foam Core Boards 3 Project Posters Post-it note pads for people who want to leave poster comments



- 2 Copies of large-format maps
- 3 Open comment boards
- 5 Sets of markers/pens





**JUNE 2018 OPEN HOUSE** WORKSHOP SET-UP



PROCESS



EXISTING CONDITIONS MAPS









BIKE NETWORK & DOT-VOTING BOARDS 3 Easels

3 24x36 Foam Core Boards 3 Project Posters Dots for voting

BICYCLE LEVEL OF COMFORT TYPES OF BICYCLE FACILITIES

BICYCLE PROGRAM IDEAS











#### Attendance

 June 26<sup>th</sup> 6:30-8:30 Little River Community Center,

Total = 45

• June 28th 4:30-6:30 Rosman Town Hall,

Total = 8

- July 9<sup>th</sup> 4:30-6:30 Rogow Room of the Total = 200 Transylvania Library,
- July 16<sup>th</sup> 4:30-6:30, Cedar Mountain Total = 30Community Center





Little River June 26, 2018

Brevard July 9, 2018

Rosman July 28, 2018

Cedar Mountain July 16, 2018



### Types of Bicycle Infrastructure





#### TYPES OF BICYCLE INFRASTRUCTURE

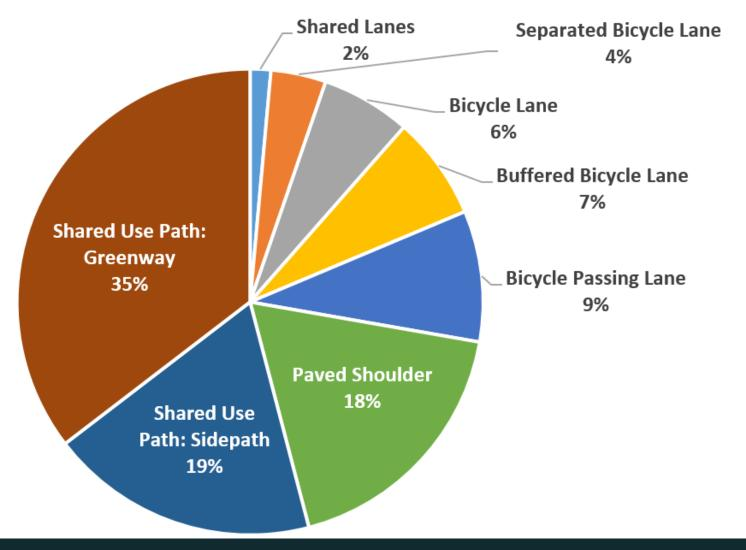


#### Which do you like best? Vote with your dots & leave comments below.





## Which type of infrastructure do you like best? (209 responses)







### Program Ideas















Demo/Pop-up Bike Projects (temporary low-cost, trial runs to test new street designs)














Other Program Ideas? (list them below!)

















Bicycle Friendly Community Application & Designation (by the League of American Bicyclists)

13



Bike Share Program 22



Program
Ideas Which do
you like
best?: (168
responses)

Which do you like best?	TOTAL
Watch for Me NC	
(bicyclist and motoris safety and enforcement campaign)	26
Bike-to-School Events & Bicycle Education/Encouragement at Schools	25
Bike Share Program	22
Bike Lane Sweeping (for future bike lanes)	19
Increased Trail Maintenance	15
Bicycle Friendly Community Application & Designation	13
Open Street Events (single day street closures that encourage	
active use of public space)	11
Brochure Map of Top Priorities	8
Public Bicycle Maintenance Stands	8
Demo / Pop-Up Bike Projects	7
Public Art as Traffic Calming (temporary or permanent)	6
Increased Police Bicycle Patrol on Greenways	4
Bicycle Transit Integration	
(bikes on buses and bike storage)	4





### **Open Ended Prompts**





## Opportunities for bicycling in Transylvania County include...

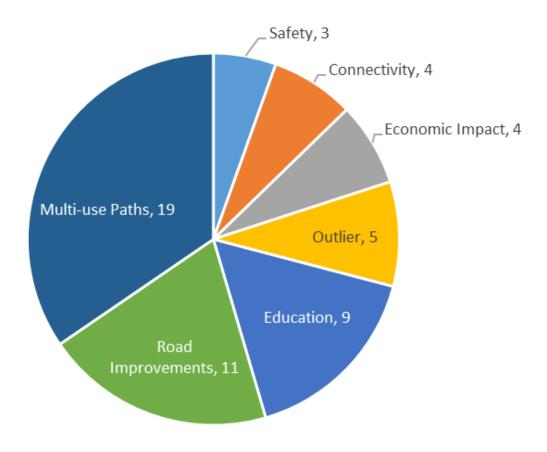
(Please write your responses below - feel free to include general and/or location specific responses)





## <u>Opportunities</u> for bicycling in Transylvania County include...

#### 55 open ended responses



For data categorization purposes, the term "multi-use paths" includes greenways, trails, bike paths, shared use paths, Ecusta Trail and NC280 Trail



## <u>Barriers</u> for bicycling in Transylvania County include...

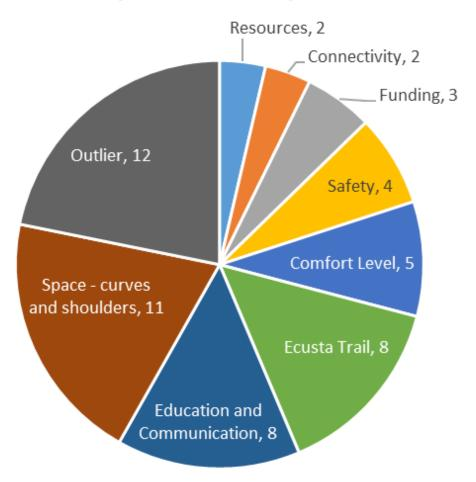
(Please write your responses below - feel free to include general and/or location specific responses)





#### <u>Barriers</u> for bicycling in Transylvania County include...

#### 55 open ended responses





## The result of this bicycle planning process should be...

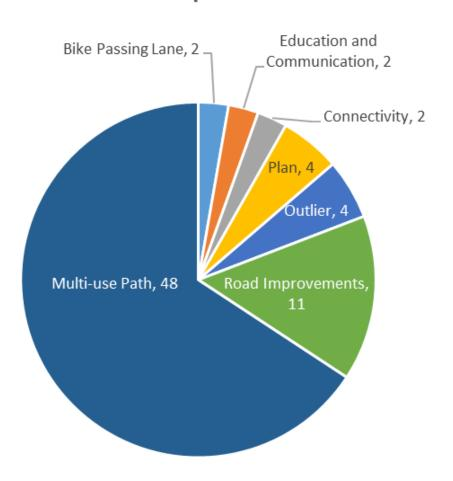
(Please write your responses below - feel free to include general and/or location specific responses)





## The result of this bicycle planning process should be...

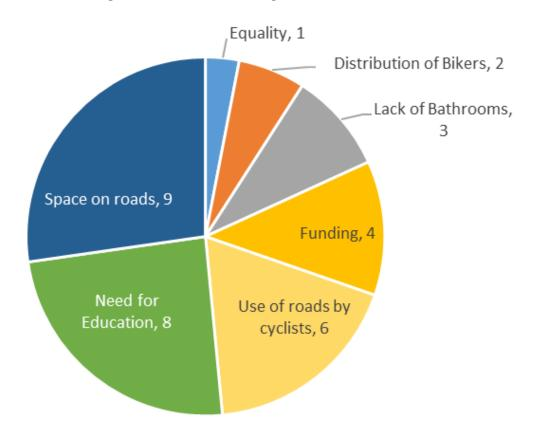
#### 73 responses





## <u>Conflict</u> points between cars and bikes include...

#### 33 open ended responses





### Please share your questions, concerns, and ideas for making this a successful plan!

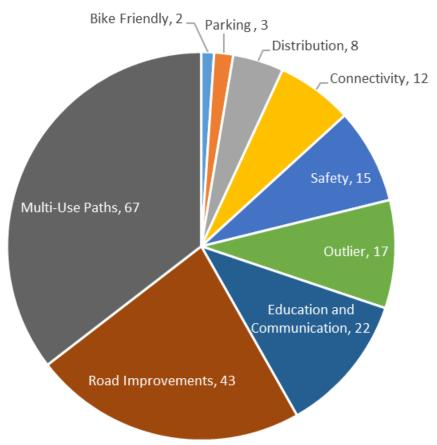
See opposite side for quick feedback & be sure to leave your contact info if you would like a reply.





Open Ended Response Question about Share your Thoughts, concerns, priorities and results

What sould you like to see? 189 open ended responses



For data categorization purposes, the term "multi-use paths" includes greenways, trails, bike paths, shared use paths, Ecusta Trail and NC280 Trail

Do you support the overall goal of this plan—to improve conditions for bicycling in Transylvania County? What would need to be different for your full support?

Do not support 1 2 3 4 5 6 7 8 9 10 Fully at all.

#### Average = 8.8

Average response (out of 39 total responses)



## Survey Data on P 5.0 Projects in Transylvania County

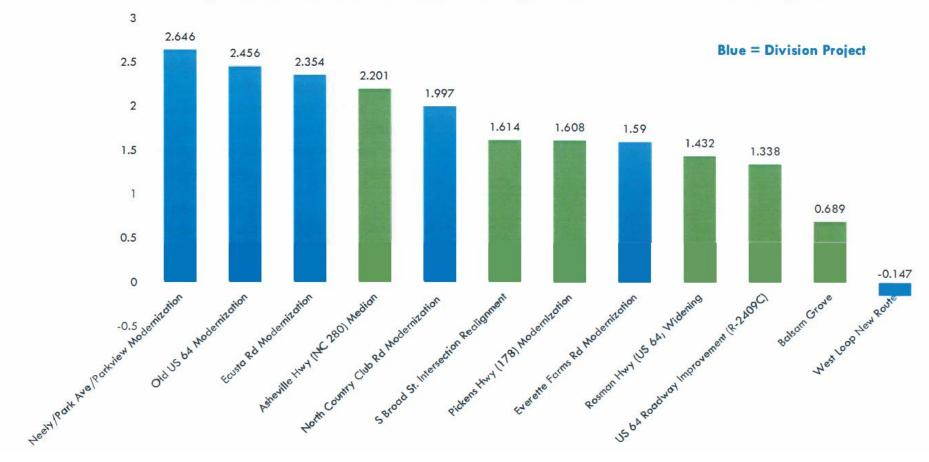
LAND OF SKY RPO 08/31/2018

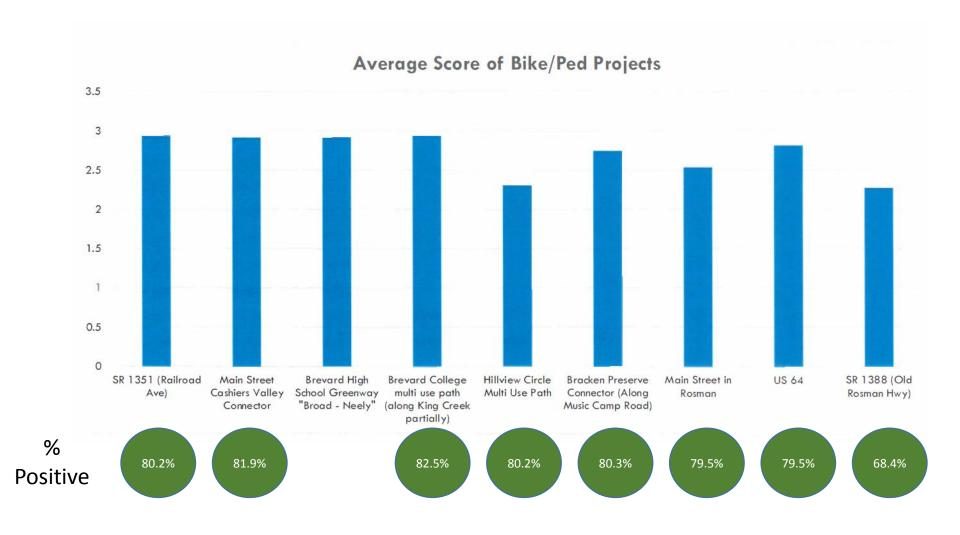
 As of the survey closing on April 30, 2018, the Transylvania County section of the RPO's survey collected 910 responses. The results in this packet provide a general overview and will be updated in-depth for the RPO TCC and TAC at a later date, but the results aim to be indicative of the public's perceived need for the projects being considered.

#### PROJECTS AS RANKED

The scoring allowed users to go project-by-project to give both positive and negative responses. Users could rate a project from a "5" (most positive) to "-5" (most negative). The results are averaged below from most to least positively received (left-to-right).









# Questions about feedback from the public open house workshops?





## Network Recommendations and Options





### Transylvania County Network – Type of Infrastructure

- Emphasis on greenways/sidepaths/multi-use paths that are physically separated from roadways
  - Wide shoulders on roadways where multi-use path is not feasible





## Transylvania County Network - Places to Connect

- Connectivity to existing trails in National Forest and State Parks
  - Connectivity to growing greenway and bike network in Brevard
- Community Connectivity
- Improve existing bike routes





## **Potential Priority Projects**





#### **US 276**

- Potential options:
  - Continue Brevard Greenway through Davidson
     Campground Trail, connect to Avery Creek Rd
  - Construct bike lanes or sidepath along US 276
     from US 276/US 64/NC 280 intersection to Avery
     Creek Rd
  - Other considerations?





#### **Brevard to Rosman**

- Potential options:
  - Sidepath or buffered bike lanes along US 64
  - Future water/sewer line generally along backroads between Brevard and Rosman
  - Multi-Use Path along Old Rosman Highway continuing along US 64
  - Other considerations?





## Gorges State Park Trailhead and Trail link

- Potential options:
  - Business/land owner interested in developing trailhead with trail connection to Gorges State Park; multi-jurisdictional coordination needed





#### Ride Transylvania County Bike Routes

#### Options:

- Prioritize paved shoulder/bike lane improvements along sections with highest automobile traffic volumes
- Standardize all routes with paved shoulders/bike lanes over time
  - Would connect all corners of Transylvania County





## Transylvania County – Steep Climbs

 Identify all steep climbs where paved shoulder/bike lanes would help significantly. Examples would include US 276, NC 215, and Walnut Hollow Road.





#### Transylvania/Brevard Interface

- Examples include:
  - Music Camp Rd from Brevard Town Limits to Bracken Preserve
  - Hap Simpson Park connectivity to Brevard High School and Elementary School
  - Neely Rd/Old Greenville Hwy/Ecusta Rd improvements
  - South and North Broad Street
  - Ecusta Trail





#### Ecusta Trail

 By far the most often mentioned improvement needed in Transylvania County





# Questions about network recommendations & potential priority projects?





#### General Schedule

#### **Task**

Task 1: Stakeholder Meetings	March 2018 – December 2018
Kickoff Meeting	<del>March 2018</del>
<del>2<sup>nd</sup> Stakeholder Meeting</del>	<del>June 2018</del>
3 <sup>rd</sup> Stakeholder Meeting	September 2018
4 <sup>th</sup> Stakeholder Meeting	November 2018
Task 2: Data Collection/Assessment	February 2018 – July 2018
Task 3: Public Involvement	Ongoing
Public Outreach Open Houses	<del>April – July 2018</del>
Task 4: Draft Comprehensive Plan	July – October 2018
Task 5: Client Review	October – December 2018
Public Outreach Open Houses	October – December 2018
Task 6: Final Plan and Presentations	December – January 2018/2019
Task 7: Bicycle Benefit Brochure	October – December 2018





#### Next Steps

- Draft Plan Completion
- Draft Plan Review
- Draft Plan Public Open House Workshops

