PLANNING AND COMMUNITY DEVELOPMENT

Jeff Adams, Director Darby Terrell, Planner Ashley Minery, Planner



106 East Morgan Street, Suite 207 Brevard, NC 28712 828.884.3205 planning.transylvaniacounty.org

TRANSYLVANIA COUNTY TRANSPORTATION ADVISORY COMMITTEE SPECIAL MEETING

August 8, 2023 at 6:00 PM in the County
Commissioners Chambers, 101 South Broad Street

AGENDA

Call to Order

- I. Welcome
- II. Public Comment (15-minute time limit. Speakers are limited to three minutes.)
- III. New Business
 - A. Discuss and approve Prioritization 7.0 List
 - B. Comprehensive Transportation Plan (CTP) Update
- IV. Public Comment (15-minute time limit. Speakers are limited to three minutes.)
- V. Board Members' Comments

ADJOURNMENT

PLANNING AND COMMUNITY DEVELOPMENT

Jeff Adams, Director Darby Terrell, Planner Ashley Minery, Planner



106 East Morgan Street, Suite 207 Brevard, NC 28712 828-884-3205 planning.transylvaniacounty.org

Agenda Item: II-A

Memorandum

From: Darby Terrell, Planner

To: Transylvania County Transportation Advisory Committee

Date: August 1st, 2023

Meeting Date: August 8th, 2023

Subject: Prioritization 7.0

Contact Info: darby.terrell@transylvaniacounty.org or (828)884-1870

Attachment(s): 1. NCDOT Slides on Statewide Improvement Program

Purpose: Vicki Eastland will be presenting the committee with the potential list of

improvement project list (roads, intersection, bridges, etc.) to be considered as

Transylvania County's list.

Background: The list is to be discussed by members to present the most needed projects in

Transylvania County for the next 10 years. Ms. Eastland will be presenting the list and helping the committee walk through the process of selecting the

projects as well as describing the next steps.

Financial Impact: None

Strategic Plan Goal Go

& Strategy:

Goal 6: "County government is service driven, transparent and performance

based with more active and engaged citizens."

<u>Strategy 6E:</u> "Provide timely, accurate, transparent and informative communication to the public and across the organization with superior

customer service delivery."

Recommendations: Staff has no recommendations at the time this memo was prepared as this

update is intended to be informative with no known actionable items.

STI Law Eligibility Definitions

- NCDOT funds six modes of transportation
- Annual budget of approximately \$5B (\$3B for STI)

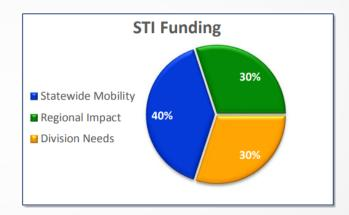
Mode	Statewide Mobility	Regional Impact	Division Needs
Highway	 Interstates (existing & future) NHS routes (July 1, 2012) STRAHNET ADHS Routes Uncompleted Intrastate projects Designated Toll Facilities 	Other US and NC Routes	All County (SR) Routes Federal-Aid Eligible Local Roads
Aviation	Large Commercial Service Airports (\$500K cap)	Other Commercial Service Airports not in Statewide (\$300K cap)	All Airports without Commercia Service (General Aviation) (\$18.5M cap)
Bicycle- Pedestrian	N/A	N/A	All projects (\$0 state funds)
Public Transportation	N/A	Service spanning two or more counties (10% cap)	All other service, including terminals and stations
Ferry	N/A	Vessel or infrastructure expansion	Replacement vessels
Rail	Freight Service on Class I Railroad Corridors	Rail service spanning two or more counties not in Statewide	All other service, including terminals and stations (no short lines)

How STI Works

Projects Submitted in SPOT On!ine

Statewide Mobility

- Selection based on 100% Data
- Projects Programmed prior to Local Input Ranking

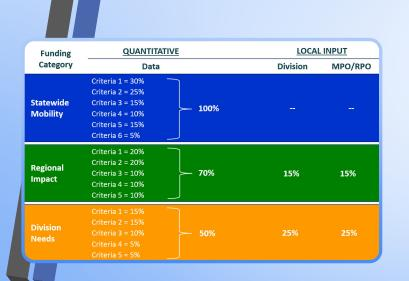


Regional Impact

- Selection based on 70% Data & 30% **Local Input**
- Funding based on population within Region (7)

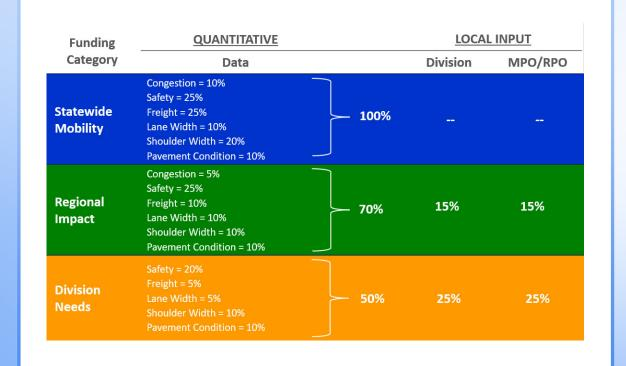
Division Needs

- Selection based on 50% Data & 50% Local Input
- Funding based on equal share for each Division (14)

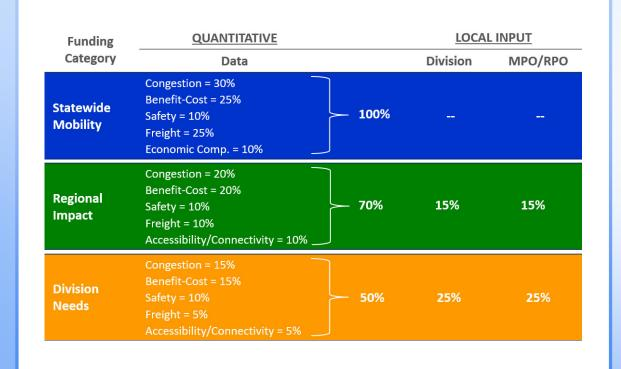


Local Input Points

- All areas receive a minimum of 1,000 LIP.
- Areas receive an additional 100 points per 50,000 people.
- Maximum number of LIP is 2,500
- Areas receive separate allocation of points per Regional Impact and Division Needs categories
- Local Input Point Methodology is required by state law and must be approved by each organization's governing board.



Highway Modernization Scoring (Default)



Highway *Mobility* Scoring (Default)

Aviation Criteria & Weights

	Statewide Mobility		Regional Impact		Division Needs
40%	NCDOA Project Rating	30%	NCDOA Project Rating	25%	NCDOA Project Rating
30%	FAA ACIP Rating	15%	Benefit/Cost	10%	Benefit/Cost
20%	Benefit/Cost	15%	FAA ACIP Rating	10%	FAA ACIP Rating
10%	Constructability Index	10%	Constructability Index	5%	Constructability Index

Bicycle/Pedestrian Criteria & Weights

Statewide Mobility	Regional Impact		Division Needs
		20%	Safety
(not eligible)	(not oligible)	15%	Accessibility/Connectivity
(not eligible)	(not eligible)	10%	Demand/Density
		5%	Cost Effectiveness

Non-Highway Scoring

Non-Highway Scoring

Rail	Criteria & Weights				
	Statewide Mobility		Regional Impact		Division Needs
35%	Benefit-Cost	25%	Benefit-Cost	15%	System Opportunities
30%	Safety	15%	Safety	10%	Benefit-Cost
15%	System Opportunities	10%	Capacity and Diversion	10%	Capacity and Diversion
10%	Capacity and Diversion	10%	Economic Competitiveness	10%	Safety
10%	Economic Competitiveness	10%	System Opportunities	5%	Economic Competitiveness

Ferry Criteria & Weights				
Statewide Mobility		Regional Impact		Division Needs
	20%	Capacity/Congestion	15%	Asset Condition
	15%	Asset Condition	15%	Asset Efficiency
(not eligible)	15%	Asset Efficiency	10%	Accessibility/Connectivity
	10%	Accessibility/Connectivity	10%	Benefits
	10%	Benefits		

Public Transportation Criteria & Weights

Mobility Projects:

Statewide Mobility		Regional Impact		Division Needs
	25%	Cost Effectiveness	20%	Cost Effectiveness
(not eligible)	20%	Demand/Density	10%	Demand/Density
(not eligible)	15%	Impact	10%	Efficiency
	10%	Efficiency	10%	Impact

Demand Response Projects:

Statewide Mobility	Regional Impact	Division Needs
	25% Cost Effectiveness	15% Cost Effectiveness
(not olivible)	20% Demand/Density	15% Demand/Density
(not eligible)	15% Efficiency	10% Efficiency
	10% Impact	10% Impact

Facility Projects:

Statewide Mobility	Regional Impact		Division Needs
		15%	Cost Effectiveness
(not oligible)	(not oligible)	15%	Impact
(not eligible)	(not eligible)	10%	Demand/Density
		10%	Efficiency

Non-Highway Scoring



Land of Sky Rural Planning Organization DRAFT Project List for NCDOT Project Prioritization, SPOT 7.0

SPOTID	Local ID	Project Category	Improvement Type	Specific Improvement	Specific Improvement Number	TIP#	Route Number	Route Name	From/Cross Street	То	Description	Local P7.0 ID	First MPORPO	First MPOR PO %	Second MPORPO	Second MPORPO %	First Divisio n	First Divisio n %	First County	SPOT 7 Status
	BC01	Regional Impact	Upgrade Roadway	1.01			US 19/23	Smokey Park Hwy	NC 151 (Pisgah Hwy)	SR 1200 (Wiggins Road)	- A,	BC01	FBRMPO	100%			13	100%	Buncombe	New Submittal
	BC02	Division Needs	Modernization	16- 'Modernize Roadway	16		SR 1130	SR 1130 Old US 19	US 19/23 (Smokey Park Hwy)	SR 1120 (Youngs Cove Road)	Moderize roadway, address intersections, include bike lanes or paved shoulders	BC02	FBRMPO	100%			13	100%	Buncombe	New Submittal
H171587	BC03/MC08	Regional Impact	Improve Multiple Intersections along Corridor	25 - 'Improve Multiple Intersections along Corridor	25		US 25/70		SR 1584 (Tillery Branch Road)	SR 1727 (Monticello Road)	Reduce Intersection Conflicts	BC03/MC 08	FBRMPO	64%	LOSRPO	36%	13	100%	Buncombe	Carryover
SPOTID	Local ID	Project Category	Improvement Type	Specific Improvement	Specific Improvement Number	TIP#	Route Number	Route Name	From/Cross Street	То	Description	Local P7.0 ID	First MPORPO	First MPOR PO %	Second MPORPO	Second MPORPO %	First Divisio n		First County	SPOT 7 Status
	HC01	Regional Impact	Intersection Improvement	10 -' Improve Intersection	10		US 276	Jonathan Creek Road	SR 1395 (Cove Creek Road	ja ja	Improve Intersection	HC01	LOSRPO	100%			14	100%	Haywood	New Submittal
	HC02	Regional Impact	Modernization	16- 'Modernize Roadway	16		NC 209	Crabtree Road	East Bound Ramps for I 40	SR 1355 (Riverside Drive)	Moderize roadway, address intersections, include paved shoulders	HC02	LOSRPO	100%			14	100%	Haywood	New Submittal
	HC03	Regional Impact	Modernization	16- 'Modernize Roadway	16		NC 209	Rush Fork Road	SR 1355 (Riverside Drive)	SR 1334 (Max Patch Road)	Moderize roadway, address intersections, include paved shoulders	HC03	LOSRPO	100%			14	100%	Haywood	New Submittal
SPOTID	Local ID	Project Category	Improvement Type	Specific Improvement	Specific Improvement Number	TIP#	Route Number	Route Name	From/Cross Street	То	Description	Local P7.0 ID	First MPORPO	First MPOR PO %	Second MPORPO	Second MPORPO %	First Divisio n	First Divisio n %	First County	SPOT 7 Status
	MC01	Regional Impact	Modernization	16- 'Modernize Roadway	16		NC 213		US 25/70		W () 1 1 1 1 1 1 1 1 1 1 1 1 1 1 1 1 1 1	MC01	LOSRPO	100%			13	100%	Madison	New Submittal
Н192570	MC02	Regional Impact	Modernization	16 - 'Modernize Roadway	16	R-2426	NC 209		US 25/70 Hot Srings	SR 1173 (Bluff Mtn Rd)	Modernize roadway to NCDOT standards, adress both horizontal and vertical curvature, include paved shoulders	MC02	LOSRPO	100%			13	100%	Madison	Holding Tank
H192572	MC04	Division Needs	Modernization	16 - 'Modernize Roadway	16		SR 1143 (Sharp Hollow Road) SR 1151 (Barnard Road)		US 25/70	French Broad River	Modernize roadway to NCDOT standards, adress both horizontal and vertical curvature, include paved shoulders	MC03	LOSRPO	100%			13	100%	Madison	Holding Tank
H111159- B	MC05	Regional Impact	Widen Existing Roadway	1 - 'Widen Esisting Roadway	1	R-5924	US 25/70		US 25/70 Business (North main St)	NC 251	Widen US 25/70 to 4-lane median divided facility.	MC05	LOSRPO	100%			13	100%	Madison	Carryover
H191972	MC06	Regional Impact	Intersection Improvement	10 -' Improve Intersection	10	= =	US 25/70/NC 213		NC 213	- , , , , , , , , , , , , , , , , , , ,	Improve Intersection and Interchange	MC06	LOSRPO	100%			13	100%	Madison	Carryover
H111159- C	MC07	Regional Impact	Improve Multiple Intersections along Corridor	25 - 'Improve Multiple Intersections along Corridor	25	R-5837	US 25/70		US 25/70 Business (North main St)	SR 1143 (Brush Creek Road)	Improve Multipule Intersections along Corridor	MC07	LOSRPO	100%	-		13	100%	Madison	Edit to Carryover

SPOTID	Local ID	Project Category	Improvement Type	Specific Improvement	Specific Improvement Number	TIP#	Route Number	Route Name	From/Cross Street	То	Description	Local P7.0 ID	First MPORPO	First MPOR PO %	Second MPORPO	Second MPORPO %	First Divisio n	First Divisio n %	First County	SPOT 7 Status
H171587	BC03/MC08	Regional Impact	Improve Multiple Intersections along Corridor	25 - 'Improve Multiple Intersections along Corridor	25	1	US 25/70		SR 1584 (Tillery Branch Road)	SR 1727 (Monticello Road)	Reduce Intersection Conflicts	BC03/MC 08	FBRMPO	64%	LOSRPO	36%	13	100%	Madison	Carryover
SPOTID	Local ID	Project Category	Improvement Type	Specific Improvement	Specific Improvement Number	TIP#	Route Number	Route Name	From/Cross Street	То	Description	Local P7.0 ID	First MPORPO	First MPOR PO %	Second MPORPO	Second MPORPO %	First Divisio n		First County	SPOT 7 Status
H190724	TC 01	Regional Impact	Access Management	11 - Access Management	11		NC 280	Asheville Highway	Northern Termini of R-5799	(SR 1323) Brickyard Road	Convert existing four lane undivided roadway to four lane divided w/ 17.5' median, bikeable shoulders and SUP.	TC01	LOSRPO	100%			14	100%	Transylvania	Holding Tank
H190361	TC02	Division Needs	Modernization	16 - 'Modernize Roadway	16		SR 1504 Old US 64	Old Hendersonville Road	US 64	SR 1533 Everett Road	Modernize Roadway, improve intersections, include curb/gutter, bikelanes, sidewalk and or SUP.	TC02	LOSRPO	100%			14	100%	Transylvania	Holding Tank
H190332	тсоз	Division Needs	Modernization	16 - 'Modernize Roadway	16		SR 1512	Ecusta Road	US 64	SR 1504 Old 64 Old Hendersonville Hwy	Modernize Roadway, improve intersections, include curb/gutter, bikelanes, sidewalk and or SUP.	TC03	LOSRPO	100%			14	100%	Transylvania	Holding Tank
H190748	ТС04	Regional Impact	Modernization	16 - 'Modernize Roadway	16		US 276	Greenville Hwy	Elm Bend	Wilson Road	Modernize roadway, Improve select intersections and construct Bike Ped accommodations based on locally adopted Bike Ped plans.	TC04	LOSRPO	100%			14	100%	Transylvania	Holding Tank
H190393	TC05	Regional Impact	Access Management	11- Access Management	11		US 64	Rosman Highway	Intersection of South Broad street and North Country Club Rd.	Median (Red Sky Knoll, private Dr.)	Convert existing TWLTL facility into four lane divided w/17.5' median. Include Bicycle and pedestrian accommodation based on locally adopted Bike/Ped plans.	TC05	LOSRPO	100%	Ý		14	100%	Transylvania	Holding Tank
H192658	тс06	Regional Impact	Modernization	16 - 'Modernize Roadway	16		SR 1388	Old Rosman Hwy	US 178	US 64	Modernize roadway, Improve select intersections and construct Bike Ped accommodations based on locally adopted Bike Ped plans.	TC06	LOSRPO	100%			14	100%	Transylvania	Holding Tank
H190370	ТС07	Regional Impact	Widen Existing Roadway	1- Widen Existing Roadway	1		US 64	Rosman Highway	SR 1337 Clement Road	Park N Ride lot Approx 800' past US 178	Widen existing twothree lane facility into four lane divided facility. Include SUP in locally adopted Bike plan.	TC07	LOSRPO	100%			14	100%	Transylvania	Holding Tank
H129079- D	,	Regional Impact	Modernization	16 - 'Modernize Roadway	16		US 64	Rosman Hwy	Indian Creek (East end of R-2409C)	East of the East Intersection w/ SR 1147 (Flat Creek Valley Road)	Widen Realign, climbing lanes, bike-able paved shoulders	,	LOSRPO	100%			14	100%	Transylvania	Carryover
H170394		Regional Impact	Intersection Improvement	10 -' Improve Intersection	10		US 64	South Broad Street	US 64 Business (South Caldwell Street), SR 1116 (North Country Club Road)		Improve Intersection alignment		LOSRPO	100%	-		14	100%	Transylvania	Carryover
H192420		Regional Impact	Intersection Improvement	10 -' Improve Intersection	10		US 276, US 64	Asheville Hwy	SR 1512 (Ecusta Road)		lupgrade intersection, remove full access to and from Ecusta Road from US 276/64. Ecusta would be right in right our. Eliminate signal phase.		LOSRPO	100%		-	14	100%	Transylvania	Carryover
H090858		Regional Impact	Modernization	16 - 'Modernize Roadway	16		US 178	Pickens Hwy	SR 1156 (Main Street) in Rosman	SR 1133 (Middlefork Road)	Modernize roadway, improve intersections, include bike-able paved shoulders.		LOSRPO	100%			14	100%	Transylvania	Carryover

SPOTID	Local ID	Project Category	Improvement Type	Specific Improvement	Specific Improvement Number	TIP # Route Number	Route Name	From/Cross Street	То	Description	Local P7.0 ID	First MPORPO	First MPOR PO %	Second MP0	cond First ORPO Divisio % n	First Divisio n %	First County	SPOT 7 Status
H190326		Division Needs	Modernization	Modernization	16	SR 1546, SR 1610, SR 1612	Neely Road, Parkview Road, Chestnut Street	US 64	US 276 Greenville Hwy	Modernize Roadway, improve intersections, include curb/gutter, bikelanes and sidewalk, or SUP		LOSRPO	100%		14	100%	Transylvania	Carryover

		Bicycle	and Pedestrian T	ransit Projects																
SPOTID	Local ID	Project Category	Improvement Type	Specific Improvement	Specific Improvement Number	TIP#	Route Number	Route Name	From/Cross Street	То	Description	Local P7.0 ID	First MPORPO	First MPOR PO %	Second MPORPO	Second MPORPO %	First Divisio n	First Divisio n %	First County	SPOT 7 Status
B171159		Division Needs	Bike/Ped	Off- Road/Separated Linear Bicycle Facility (Bicycle)	2		US 64	Rosman Hwy	SR 1116 North Conuntry Club Rd		Construct Off Road multi use Path from US 64 Rosman HWY, near the SUBWAY RESTAURANT along NORTON and NICHOLSON CREEKS SR 1116 North Country Club Rd across from the Brevard High School		LOSRPO	100%			14	100%	Transylvania	Holding Tank
B171356		Division Needs	Bike/Ped	Off- Road/Separated Linear Bicycle Facility (Bicycle)	2			Off road along Kings Creek crossing Brevard College	SR 1546 ('Neely Road)	Railroad Ave	Construct a Multi-use-path from Neely Road to Railroad Ave. Along or near existing service road from Neely crossing between the athletic fields at Brevard College, along King Creek Loop then along King Creek crosing US 64 and continuing to Railroad Ave.		LOSRPO	100%			14	100%	Transylvania	Holding Tank
B171358		Division Needs	Bike/Ped	Off- Road/Separated Linear Bicycle Facility (Bicycle)	2			Hillview Circle/Rout Drive along Norton Creek to Holbombe Road	Intersection of Mills Ave and Cashiers Valley Road	SR 1350 (Probart Street)	Construct a Multi-use-path along Hillview Circle to Rout Drive then off road along Norton Creek to Holcombe Rd ending at Probart Street near the Brevard Music Center enterence.		LOSRPO	100%			14	100%	Transylvania	Holding Tank
B171360		Division Needs	Bike/Ped	Off- Road/Separated Linear Bicycle Facility (Bicycle)	2			Probart St/Music Camp Rd/Pinnacle Rd	SR 1350 (Probart Street)	Bracken Preserve	Construct a Multi-use-path along Probart Street to Music Camp Road then along Pinnacle Road to Bracken Preserve.		LOSRPO	100%			14	100%	Transylvania	Holding Tank
B192926		Division Needs	Bike/Ped	Protected Linear Pedestrian Facility (Pedestrian)	7			Morris Road	US 276 US 64 Asheville Hwy	SR 1512 Ecusta Road	Construct sidewalk along both sides of Morris Road between Asheville Hwy and Ecusta Road		LOSRPO	100%			14	100%	Transylvania	Holding Tank
B192927		Division Needs	Bike/Ped	Protected Linear Pedestrian Facility (Pedestrian)	7			Osborne Road	US 276 US 64 Asheville Hwy	SR 1504 Old Hendersonville Road	Construct a sidewalk along Osborne Road between Us 64 Asheville Hwy and SR 1504 Old Hendersonville Road		LOSRPO	100%			14	100%	Transylvania	Holding Tank

SPOTID Lo	ocal ID	Project Category	Improvement Type	Specific Improvement	Specific Improvement Number	TIP#	Route Number	Route Name	From/Cross Street	То	Description	Local P7.0 ID	First MPORPO	First MPOR PO %	Second MPORPO	First Divisio n	Control of the Contro	First County	SPOT 7 Status
B171358		Division Needs	Bike/Ped	Off- Road/Separated Linear Bicycle Facility (Bicycle)	2		SR 1350	Probart Street	2 - 21	Mills Ave	Construct a multi use path along the north side of Hillview Circle to Rout Drive (near the Transylvania County Head-start). Then along Norton Creek to Holcombe Road to SR 1350 (Probart Street)		LOSRPO	100%		14	100%	Transylvania	Holding Tank

T192944	Division Needs	Transit	Construct a Park n Ride	7	NC 280	This Park n Ride lot will be located just south of Turkey Pen round on the East side of NC 280 just inside Transylvania County.			Construct a Park n Ride with bus shelter, lighting and trash receptacles.	LOSRPO	100%	14	100%	Transylvania	
---------	-------------------	---------	----------------------------	---	--------	--	--	--	--	--------	------	----	------	--------------	--

SPOT ID	Project Category	Route / Facility / Project Name	From / Cross Street / Location	To / Cross Street	Description	Specific Improvement Type	Regional Impact Quantitative Score (Out of 70)	Division Needs Quantitative Score (Out of 50)	Primary Purpose	P7.0 Status (April Draft)	Comments
			Carryo	ver Projects	NO ACTION REQUIRED						
129079-D	Regional Impact	US 64	Indian Creek (East end of R-2409C)	East of the east intersection with SR 1147 (Flat Creek Valley Road)	Widen Realign and Climbing Lanes	16 - Modernize Roadway	28.70	20.04	Increase Mobility, Reduce travel time	Carryover	Does not Count as a Submittal
170394	Regional Impact	TUS 64 (South Broad Street)			Improve Intersect alignment	10 - Improve Intersection	36.75		Increase Mobility, Reduce travel time, Relieve congestion caused by poor alignment	Carryover	Does not Count as Submittal
H192420	Regional Impact	US 276 (Asheville Highway), US 64 (Highway US 64 Asheville Highway)	SR 1512 (Ecusta Road)		Upgrade intersection remove full access to and from Ecusta road From US 276/64. Ecusta would be right in right out. Eliminate signal phase.	10 - Improve Intersection	43.84	32.72	Eliminate full movement intersection/signal phase to improve traffic flow and mobilization, eliminating back up into the intersection at US 64/276 and NC 280 Pisgah Forest due to the functionally obsolete bridges and substandard turn lane on US 64/276 on to Ecusta road. Reduce conflicts with pedestrians as the main Entrance for the Brevard Multi Use Path into the Pisgah National Forest.	Carryover	Does not Count as a Submittal
1090858	Regional Impact	US 178	SR 1156 (Main Street) in Rosman	SR 1133 (Middlefork Road)	SR 1156 (MAIN STREET) IN ROSMAN TO SR 1133 (MIDDLEFORK ROAD) MODERNIZE ROADWAY.	16 - Modernize Roadway	N/A	N/A	Improve mobility,safety and connectivity for all modes of transportation.	Carryover	Does not Count as a Submittal
190326	Division Needs	SR 1546 (Neely Road), SR 1610 (Parkview Drive), SR 1612 (Chestnut Street)	US 64	US 276 (Greenville Highway)	Modernize roadway, improve intersections, include curb and gutter bike lanes and sidewalk	16 - Modernize Roadway	N/A	23.23	Improve connectivity between neighborhoods, schools, parks, provide alternate route for intra-city traffic	Carryover	Does not Count as a Submittal
190724	Regional Impact	NC 280 (Asheville Highway)	Northern Termini of R-5799	SR 1323 (Brickyard Road)	Upgrade roadway, Eliminate 5 lane section to 4 lane divided add multi use path on one side and bike lanes. Widen 4 lane undivided section to four lane divided with a 17.5' median. Continue Multi use path and bike lanes.	11 - Access Management	26.61	19.32	Improve mobility between Transylvania, Henderson, and Buncombe Counties, Provide pedestrian facilities, safety for all users.	Holding Tank	Counts as a Submit
190361	Division Needs	SR 1504 (Old Hendersonville Highway)	US 64	SR 1533 (Everett Road)	Upgrade roadway to NCDOT standards with Bike facilities	16 - Modernize Roadway	N/A	26.08	Improve connectivity for all modes of transportation	Holding Tank	Counts as a Submit
90332	Division Needs	SR 1512 (Ecusta Road)	US 64	SR 1504 (Old NC 94)	Modernize Roadway, improve intersections, include curb/gutter, bike-lanes, sidewalk and or SUP.	16 - Modernize Roadway	N/A	16.75	Upgrade roadway to current NCDOT standards to improve safety for all users	Holding Tank	Counts as a Submit
90748	Regional Impact	US 276 (Greenville Highway)	SR 1540 (Wilson Road)	SR 1543 (Elm Bend Road)	Upgrade roadway to current standards Modernize roadway, and construct Bike Ped accommodations based on locally adopted Bike Ped plans.	16 - Modernize Roadway	24.23		upgrade roadway to improve mobility and safety for all users	Holding Tank	Counts as a Submit
.90393	Regional Impact	US 64 (Rosman Highway)	Intersection of South Broad street and North Country Club Road	Existing median near Red Sky Knoll Drive	Widen & upgrade roadway, Convert existing TWLTL facility into four lane divided w/17.5' median. Include Bicycle and pedestrian accommodation based on locally adopted Bike/Ped plans.	11 - Access Management	28.74	20.86	mprove mobility and safety for all users	Holding Tank	Counts as a Submitt
92658	Division Needs	SR 1388 (Old Rosman Highway)	US 64 (Rosman Highway)	US 178 (Pickens Highway)	Upgrade Roadway to current NCDOT standards, and construct Bike Ped accommodations based on locally adopted Bike Ped plans.	16 - Modernize Roadway	N/A	15.61	Upgrade roadway to current NCDOT standards, include a shared use path. To ncrease mobility and safety for all users	Holding Tank	Counts as a Submit
90370	Regional Impact	US 64 (Rosman Highway)	SR 1337 (Clement Road)	Park-n-Ride lot approximately 800 feet past US 178	Widen roadway to 4 lane divided, include Shared Use Path	1 - Widen Existing Roadway	23.18		mprove mobility and safety	Holding Tank	Counts as a Submit
	Division Needs	SR 1356 (McLean Road)	(Railroad Avenue)		Improve intersection proposed roundabout	10 - Improve Intersection			mprove traffic flow, connectivity and safety or all users. Consider high volume of pedestrians and bicycles as well as high number of freight vehicles.	New submittal	Counts as a Submit

SPOT ID	Project Category	Route / Facility / Project Name	From / Cross Street / Location	To / Cross Street	Description	Specific Improvement Type	Regional Impact Quantitative Score (Out of 70)	Division Needs Quantitative Score (Out of 50)	Primary Purpose	P7.0 Status (April Draft)	Comments
H190385	Regional Impact	US 64 (Asheville Highway)	From Northern Termini of R-5800, Fortune Cove Road	To Southern Termini of R- 5799, Pisgah Forest intersection	Upgrade roadway to improve mobility, connectivity and safety for all users. To include replacement of bridges over The Davidson River.	16 - Modernize Roadway	22.56	19.74	improve mobility, connectivity and safety for all users add bike and pedestrian facilities	Holding Tank	Counts as a Submittal
Н192416	Regional Impact	US 276 (Greenville Highway)	SR 1610 (Parkview Drive), SR 1543 (Elm Bend Road)		Construct a roundabout at intersection provide bike and pedestrian facilities.	10 - Improve Intersection	21.30	16.12	Address intersection alignment issues, improve traffic flow from down town Brevard , Brevard high school & Brevard middle school, provide bike & pedestrian facilities, and safety.	Holding Tank	Counts as a Submittal
H190316	Division Needs	SR 1533 (Everett Road)	ISR 1578 (Crah Craek Road)	SR 1504 (Old Hendersonville Highway)	Modernize Roadway, include bike-lanes or bike-able paved shoulder	16 - Modernize Roadway	N/A	20.12	Upgrade roadway to current NCDOT standards to improve safety for all users.	Holding Tank	Counts as a Submittal
H190826	Division Needs	(Railroad Avenue)	ILIS 64/276 at SR 1346 (Nicholson Creek	US 64/276 at Jackson Court / SR1610 (Chestnut Street)	Construct two lane road. Part on new location. Railroad Avenue	6 - Widen Existing Roadway and Construct Part on New Location	N/A	11.37	Improve connectivity by offering an alternate route for intra-city traffic. Improve connectivity for schools and neighborhoods on west side of Brevard.	Holding Tank	Counts as a Submittal
NEW Project	Regional Impact	US 276 (Greenville Highway)	SR 1535 Casecade Lake Road		Improve intersection proposed roundabout	10 - Improve Intersection			Improve traffic flow, connectivity and safety for all users.	New submittal	Counts as a Submittal (No submitting this round, Pursuing other funding source)

Transylvania County, August 2023, Project Development Update

Burtus IB			R/W Acq	Lubu	
Project ID	County	Description	Begins	Let Date	Project Manager
BP14.R022	TRANSYLVANIA	Replace Bridge #11 on SR1559 over Walker Creek	2/11/2024	2/11/2025	Zach Shuler
BP14.R012	TRANSYLVANIA	Replace B-5972 over trib to Tucker Creek on SR 1324	1/9/211/13/20	1/25/2028	Zach Shuler
17BP.14.R.181	TRANSYLVANIA	Bridge NO. 61 on SR 1309 (Silversteen Rd.) over Parker Creek.	1/15/2021	1/9/2024	Zach Shuler
17BP.14.R.183	TRANSYLVANIA	West Fork French Broad River on SR 1309 (Silversteen Rd.)		8/8/2023	Zach Shuler
BP14.R039	TRANSYLVANIA	Replace Bridge over French Broad River on SR 1135 (Old Turnpike Rd.)	11/11/2024	11/11/2025	Zach Shuler
HB-0026	TRANSYLVANIA	REPLACE BRIDGE 870030 OVER FRENCH BROAD RIVER ON SR 1533 (EVERETT ROAD)	5/15/2024	2/16/2025	Zach Shuler
EB-6037B	TRANSYLVANIA	ECUSTA RAIL TRAIL		Not Programmed	Lonnie Watkins
R-5763	TRANSYLVANIA	SR 1540 (WILSON ROAD)FROM SR 1504 (OLD US 64) TO US 276.UPGRADE ROADWAY	3/21/2022	11/19/2024	Barry Mosteller
R-5799	TRANSYLVANIA	INTERSECTIONS OF US 64, US 276 and NC 280 CONSTRUCT INTERSECTION IMPROVEMENTS.	8/19/2021	8/15/2023	Barry Mosteller
R-5800	TRANSYLVANIA	US 64 FROM US 276, FORTUNE COVE RD TO US 64 BUSINESS (N. CALDWELL ST). CONSTRUCT MEDIAN AND ACCESS CONTROL MEASURES.	3/1/2023	4/15/2025	Barry Mosteller
HA-0002	TRANSYLVANIA	MOUNTAIN INDUSTRIAL DRIVE EXTENSION CONSTRUCT ROAD EXTENSION IN JENNINGS INDUSTRIAL PARK.	4/7/2022	1/23/2024	Garrett Higdon
HF-0004	TRANSYLVANIA	US276, INSTALL GUARDRAIL AND CONSTRUCT SIDEWALK AND INSTALL GUARDRAIL FROM SLIDING ROCK TO PROPOSED OFF-SITE PARKING			Garrett Higdon

NCDOT, Transylvania County, July 2023, Construction Updates

					Revised	
				Completion	Completion	Completion
County	TIP#	Route	Location Description	Date	Date	Percent
Transylvania	R-5605	US-64	DAVIDSON RIVER VILLAGE CONNECTOR FROM US-64 TO US-276/US-64 IN PISGAH FOREST.	4/30/2018	12/1/2023	92%
Transylvania	17BP.14.R.182	SR 1131	Bridge No. 108 on SR 1131 (Middlefork Rd.) over Middle Fork French Broad River.	4/19/2023		90%
	R-5794I, U-		US 64 BUS S. CALDWELL ST APPROXIMATELY 70 FEET SOUTH OF INT WITH BRACKEN LN, US 64 FROM JUST			
Transylvania	5104	US-64	WEST OF BREVARD ACADEMY	6/25/2023	10/21/2023	75%
			RESURFACING ON US 64 (ROSMAN HWY) AND VARIOUS SECONDARY ROUTES THROUGHOUT			
Transylvania		US-64	TRANSYLVANIA COUNTY	10/15/2023		3%
Transylvania	B-5550	SR 1351	BRIDGE OVER KING CREEK ON SR 1351 (RAILROAD AVE.)	6/14/2024		4%

PLANNING AND COMMUNITY DEVELOPMENT

Jeff Adams, Director Darby Terrell, Planner Ashley Minery, Planner



106 East Morgan Street, Suite 207 Brevard, NC 28712 828-884-3205 planning.transylvaniacounty.org

Agenda Item: II-B

Memorandum

From: Darby Terrell, Planner

To: Transylvania County Transportation Advisory Committee

Date: August 1st, 2023

Meeting Date: August 8th, 2023

Subject: Comprehensive Transportation Plan Update

Contact Info: darby.terrell@transylvaniacounty.org or (828)884-1870

Attachment(s): 1. CTP ppt

2. Transylvania County Survey Comment List

Purpose: Daniel Sellers will be presenting the committee with a breakdown of the

comments received during the Public Comment period of CTP.

Background: The presentation will be divided up in comments for each type of category,

such as multi-use path, transit, and highway project, etc. Mr. Sellers also sent staff the breakdown of the comments that were received, please see attached

all documents.

Financial Impact: None

Strategic Plan Goal

& Strategy:

Goal 6: "County government is service driven, transparent and performance

based with more active and engaged citizens."

<u>Strategy 6E:</u> "Provide timely, accurate, transparent and informative communication to the public and across the organization with superior

customer service delivery."

Recommendations: Staff has no recommendations at the time this memo was prepared as this

update is intended to be informative with no known actionable items.



Transylvania County CTP

Public Comment Summary


August 8, 2023

Connecting people, products and places safely and efficiently with customer focus, accountability and environmental sensitivity to enhance the economy and vitality of North Carolina

Previous Public Involvement Efforts

The table below lists core working group as part of the Transylvania County CTP. In order to ensure we are receiving input that is representative of the county as a whole, we ask that you identify which group(s) you associate with, attend meetings, or

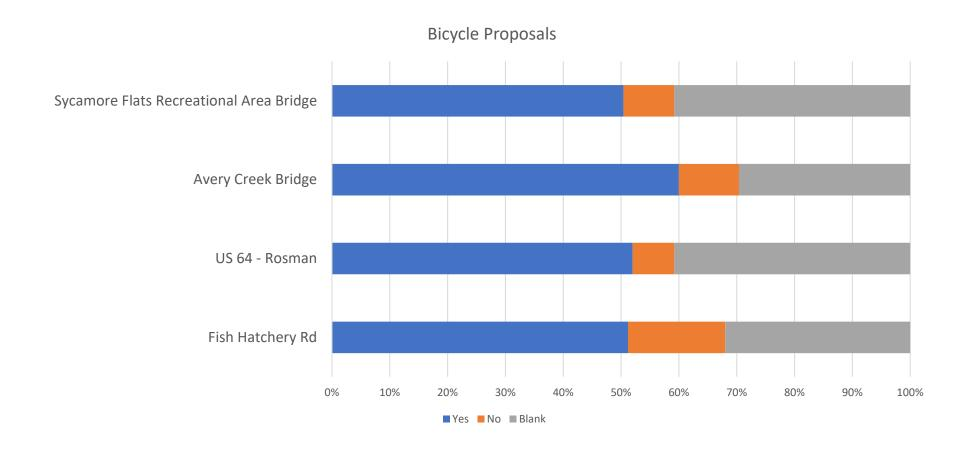
CTP Working Group Members							zon														l c		3	re	
Mambare	Alan Justice	Brian Shelton	Clark Lovelace	David Carter	David Joyce	Eric Caldwell	Glenda McCarson	leff Owenby	Jaffrey Merrill	Judith Sekolg	Kate Hayes	Kevin Shaok	Lee McMinn	Mack McNeely	Mark Burrows	Mark Tooley	Richard Houck	Scott McCall	leff Carter	Amy Freeman	Patricia Teixeira	Sylvia Petit	Emmett Cassiste	Jimmy Whitmire	Don Surrette
Stakeholder	7	20	*	9	3	0	- Pa	ő	rey	£	Ť	S U	ĕ	S N	- ×	¥	25	2	ā	100	문	2	i e	m,	1 3
Group	Ala	aria aria	ð	Day.	VEO.	표	Gle	Jaf	Jaff	Jud	Kat	Kev	3	Ma	N	Ma	Rich	200	Jeff	A	P. St.	ş	E	mil	è
Agriculture /Forestry				х	Г	х							П					х		х	Г			х	Г
Environment/Natu	Т		Г		Г	х	Т		П		х	х	х			х	х			T	Т		Г		Г
ral Resource Pisgah National	H		\vdash		\vdash	-	H		Н			x	x	Н	Н	-	x	-	_	┝	×		Н		Н
Forest												х	×												Ĺ
Senior Citizens				х													х			Х	Х	х)
Children																				Х	х				Œ
Pedestrian			l																	×	l x				Ĺ
advocate	_		_		_		_																Ш		╙
Bicycle/Greenways advocate											х	х	х			х	х				l				ı
Medical/Hospital	\vdash		-		-	Н	-	-	Н	-					Н										г
Community	ı		l		ı							х								х	х				Ĺ
Transit Provider	$\overline{}$						-								П					T	т				Г
Transit Rider	Г		Г		Г		Г		П												х		П		Г
Minority Group:	\vdash						\vdash						П		П					х	x				Г
Latino/Hispanic	ı		l		ı															×	×				Ĺ
Minority Group: Other					Г															х	х				Γ
Rosenwald	\vdash		\vdash		\vdash	Н	\vdash	\vdash	Н	\vdash		_	-	Н	Н			-	_	\vdash	-		\vdash		Н
Community			l																	х	x				Ĺ
Limited English	\vdash		\vdash		\vdash	Н	-	-	Н	\vdash			-	Н	Н			_	_	5	_		Н		۲
Proficiency			l																	P	ı				Ĺ
Schools (K-12)	\vdash		\vdash		-	Н	-	-	Н	Н		_		Н	Н			_		Ė	х		Н		Н
College/Higher	\vdash		-		-	Н	-	-	Н	Н		_			Н					\vdash	-		Н		Н
Education			l								х		х								ı				Ĺ
Economic	Т		\vdash			х								х		х					х				,
Development			l			^								^		^					l^				Ľ
Workforce /Lower																									Г
Income Advocates			l																		х				Ĺ
(WCCA)	_		<u> </u>		_	ш	_	<u> </u>	ш	\vdash		_	\vdash		ш			_	_		⊢		ш		⊢
Utilities – Water /Sewer /Power			l			х						х									ı				Ĺ
Freight Movement	_		⊢		-	Н	_	⊢	Н	Н		_	\vdash		Н	х		_	_	\vdash	-	-	Н		Н
Emergency	\vdash		\vdash		-	Н	\vdash	\vdash	Н	\vdash		_	-	Н	Н	^		-	_	\vdash	-		Н		Н
Services			l	х							х	х					х				x				Ĺ
Industrial	\vdash		\vdash		-	Н	-	\vdash	Н	\vdash		_	-	Н	Н			-	_	\vdash	-	\vdash	Н		Н
/Commercial			l			х								х		х					ı				Ĺ
Tourism	\vdash		\vdash		-	Н	-	-	Н	Н		х	х		Н			х		\vdash	_		Н		Н
Special	Т		-		$\overline{}$								-					-		Н					Г
Destinations			l									х						х			ı		х		Ĺ
Military/Veterans	\vdash						\vdash						х				х								Г
Summer Camps	Н		\vdash		Н		Н		Н		Н				Н				х	H			Н		r
Medically	-		\vdash		-	Н	-	\vdash	Н	\vdash		_	-	-	Н			_	_	\vdash	-		Н		۲
Uninsured / High																				×					ı
Risk Dupont State	\vdash		\vdash		\vdash		\vdash		Н		H		\vdash		Н		Н		-		-		\vdash		Н
Forest			х																						ı
Rosman	Г		х		Г		Г		П				П		П						Г		П		Γ
Blue Ridge Pkwy	Г		х		Г		Т						П		П						Г		П		Ī
Lake Toxaway	Т		х				\vdash													\vdash					۲
-	Н		\vdash		\vdash		Н		Н				Н		Н		\vdash		_				Н		r
	_		<u> </u>		_		_		Ш		Ш		\vdash		Ш		Ш			\vdash	\vdash		Ш		L
																									Ü



Background on Survey

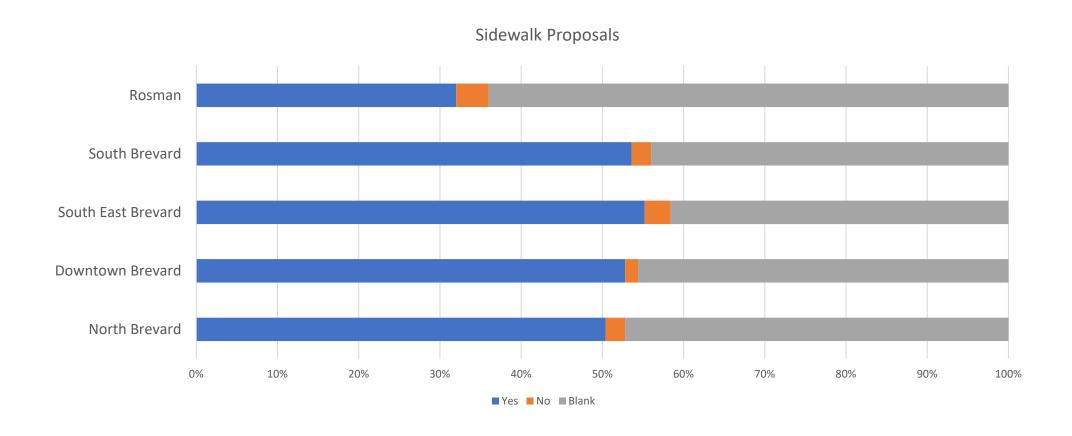
- Survey was developed in MetroQuest allowing interactive mapping, voting, and comments.
- Survey was split into two because of the size and complexity
 - One Survey had the Highway mode, Intersection and Bridges, as well as Transit proposals
 - The other had Bicycle, Pedestrian, and Multi-Use Path proposals.
- Survey was conducted in December '22 and January '23, with a public workshop in January
- 125 people filled out each survey.
- Each proposal was shown on a map, clicking on it would:
 - show a short description,
 - provide a comment box, and
 - gave the taker the opportunity to answer the question "Is this project needed?"

Bicycle: 4/4 Proposals with Net Support



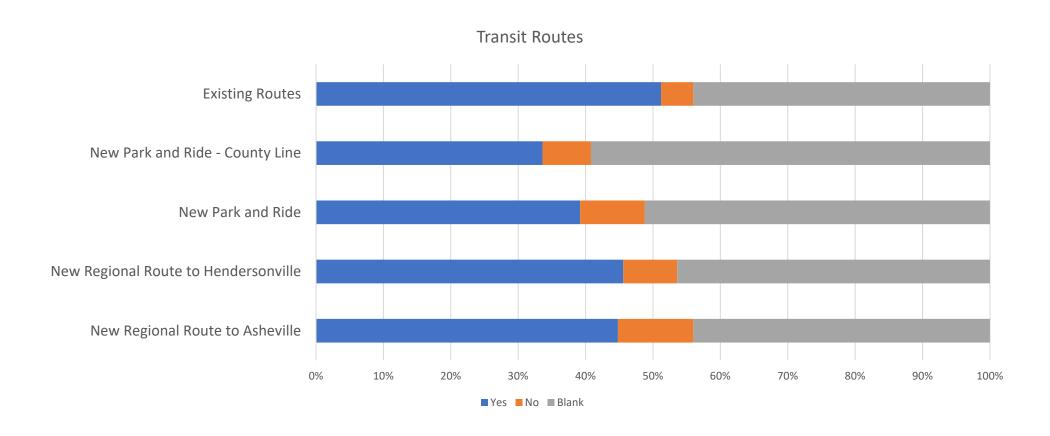


Sidewalks: 5/5 Proposals with Net Support





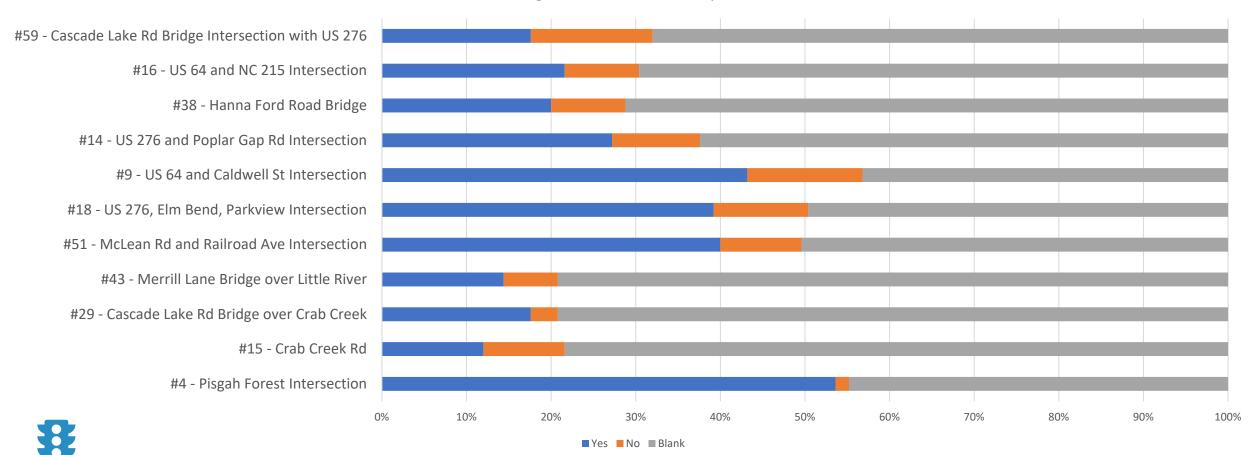
Transit Routes: 5/5 Proposals with Net Support



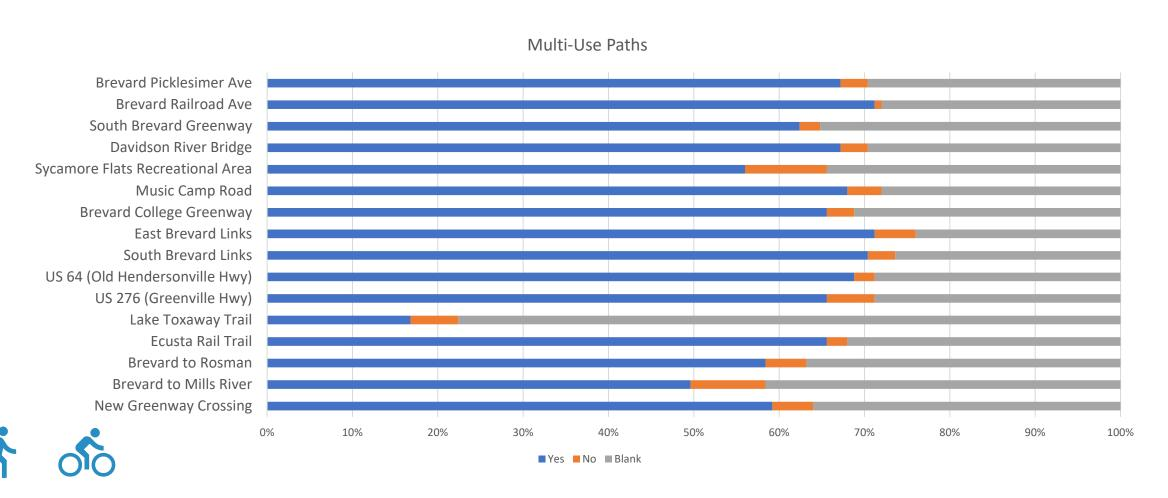


Bridge and Intersection: 11/11 Proposals with Net Support

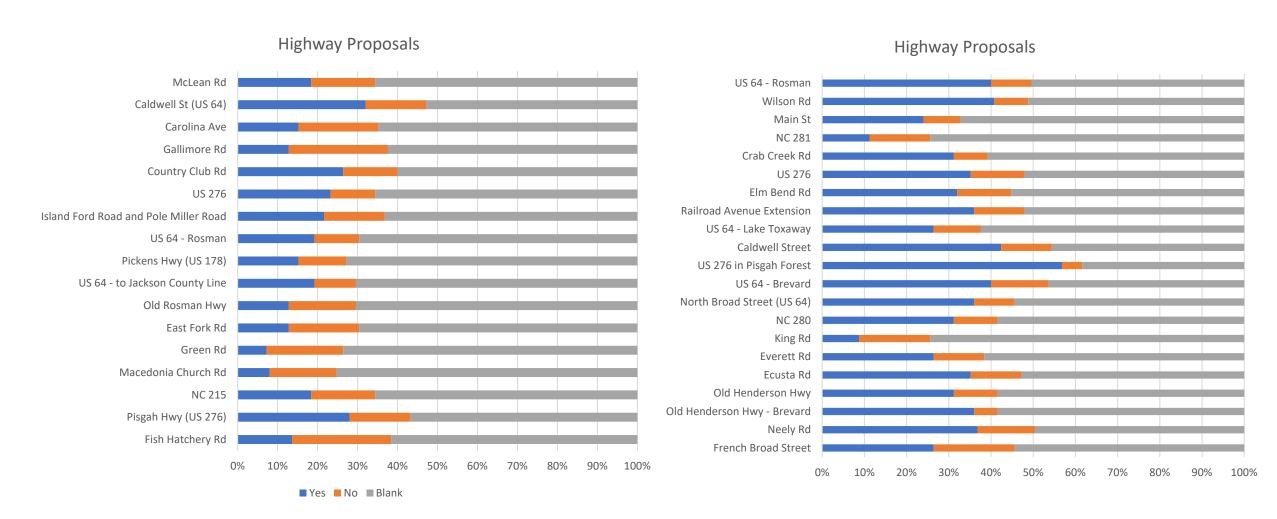




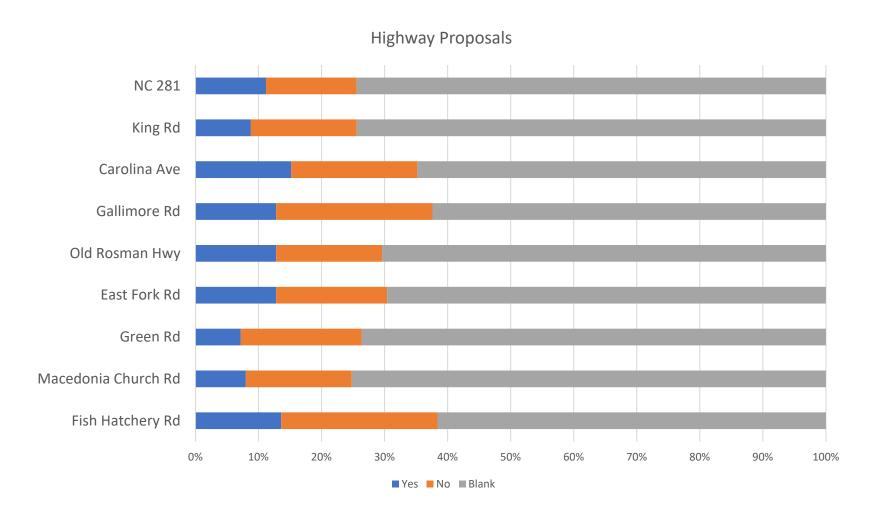
Multi-Use Paths: 16/16 Proposals with Net Support



Highways: 29/38 Proposals with Net Support



Highways: 9/38 Proposals with Out Net Support





Comments received at the Survey Workshop

- Ten people submitted paper comment sheets at the workshop
 - One person opposed Railroad Ave
 - One person said more work was needed on Sidewalks on King Street
 - Three people opposed the roundabout at US 276 and Elm Bend Rd and would prefer the signal
 - Three people supported more paths to get bicyclist out of roads
 - One person supported more places to park and lock up bikes
 - One person supported more funds for expanding transit service to nights and weekends
 - One person questioned if Elm Bend Rd floods. I don't have any records of it doing so
- Several commented that the survey was hard to take. Especially those who wished to review every project. Information overload was mentioned. As well as the generic nature of some of the project descriptions.
 - This was driven by the sheer number of proposals. Limitations of the software. And more digital than in person participation.



Final Comments

- "The roads in Transylvania County desperately need updating. We need more multiuse trails and bike lanes on our roads."
- "Thanks for soliciting public input. We definitely need safer alternatives for cyclists and pedestrians in TC. Request you also look at the timing of the lights and pedestrian walk signs in downtown Brevard."
- "Overall I am encouraged by a lot of these projects but I really do NOT want to see our idyllic county taken over by wider, straighter roads. More impervious surface area/wide lanes means more runoff, more heat, faster cars. The daylighting & sightline work NCDOT has done is terribly ugly. In roads where shoulders are going to be constructed, they are just "shoulders" --they should be designated bike lanes if they must exist. Go all-in on getting people OUT of cars, then consider updating roads."
- "Improving safety for bikers by creating bike lanes and multi-use pathways is vital for this areas growth. Connectivity of neighborhoods should also be a focus. I only voted no on the connectivity between Rosman and Brevard because I would rather focus on finishing current multi-use paths before starting new projects."
- "Thanks!"



Contact Us

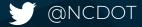
Daniel Sellers

dcsellers1@ncdot.gov 909-707-0978

Vicki Eastland

landofskyrpo.org 828-251-6622










► NCDOTcommunications



ncdotcom



ncdot_comm

Thank you!

Set	Item	Comment
Multi-Use Path	Brevard College	Better clear this w/Brevard College and don't expect them to pay for it
Recommendations	Greenway	
Multi-Use Path	Brevard College	No brainercant believe it hasnt been done.
Recommendations	Greenway	
Multi-Use Path	Brevard Picklesimer	There's currently no really safe way to bike to the west side of town so this should be a high priority
Recommendations	Ave	
Multi-Use Path	Brevard Picklesimer	Can't find Picklesimer Ave. This appears much more satisfactory than Caldwell Street that I heard
Recommendations	Ave	"floated" around. Caldwell is NOT appropriate as long as it remains a through-route for trucks.
Multi-Use Path	Brevard Railroad Ave	This is high on the list and already in action. Please make sure there are plenty of signs and safety
Recommendations		precautions for both the cars and bikes/peds as these are constructed.
Multi-Use Path	Brevard to Mills River	Maybe needed at a later date.
Recommendations	D 1. A4:11 D:	
Multi-Use Path	Brevard to Mills River	Nice, but not as a priority as the Ecusta Trail needs to be.
Recommendations	Droverd to Mills Diver	With the wide streets already and appears room on right of ways, this would not be as symborsome
Multi-Use Path Recommendations	Brevard to Mills River	With the wide streets already and appears room on right of ways, this would not be as cumbersome.
Multi-Use Path Recommendations	Brevard to Mills River	YES! PLEASE DEVELOP A SAFE WAY TO RIDE/WALK NORTH.
Multi-Use Path	Brevard to Mills River	GET ON IT!!! This would be huge. I'd love to be able to ride my bike to North Mills River for mountain
Recommendations		biking/gravel, or to Sierra Nevada/Riveter, or hell even the airport!! I would absolutely ride a bike to
		the airport, lock it up for a few days, then ride home when I return.
Multi-Use Path Recommendations	Brevard to Mills River	Only if the lane is fully separated from the highway traffic.
Multi-Use Path	Brevard to Mills River	This would provide much needed access for neighborhoods and provide ways for commuting and
Recommendations		recreating access to Turkeypen Gap area and Pisgah Forest
Multi-Use Path	Brevard to Rosman	I find it suitable but not high priority
Recommendations		
Multi-Use Path Recommendations	Brevard to Rosman	lower priority than in town
Multi-Use Path	Brevard to Rosman	Would hugely impact and bring communities together. I feel like Rosman is a world away
Recommendations		
Multi-Use Path	Brevard to Rosman	Off road bike trails are far more safe than on road. The on road biking should be controlled esp on
Recommendations		those roads with blind curves. Like east fork and rt 178 there should be bike free days and or times to
		eliminate or lessen traffic issues bikes should be registered or licensed to assist with trail costs this
		policy should be across the county it would be safer bring in money and ease the tension between
		bikers and drivers
Multi-Use Path	Brevard to Rosman	The portions along the highways will be in conflict w/motor vehicles w/out proper separation. Safety
Recommendations	Decreed to Decree	problems on highways.
Multi-Use Path	Brevard to Rosman	This will have the possibility of connecting two Transylvania communities, and help reduce bike traffic
Recommendations		on the road for bikers heading to Cathy's Creek, and allow more bike commuting, and people to walk for health exercise
Multi-Use Path	Brevard to Rosman	A safe way to connect Brevard to Rosman is definitely needed especially as the land between the two
Recommendations	Sievara to Rosinari	towns becomes developed.
Multi-Use Path	Brevard to Rosman	YES! All for longer distance pathways. This would support and encourage economic growth in Rosman
Recommendations		and make access to popular cycling routes like Cathy's Creek Road and 215 much safer. Plus you even
		start to allow safer self-shuttling with bikes for river paddling.
Multi-Use Path	Brevard to Rosman	Only if the lane is a fully separated from the highway traffic.
Recommendations		
Multi-Use Path	Davidson River Bridge	Bridges are very expensive. I would recommend one here and the one further in. If it is one or the
Recommendations		other, would need to see the plans. Not sure if a heavy traffic area is best or where there isn't.
		Maybe the traffic one where-ever there is parking convenient.?
Multi-Use Path	Davidson River Bridge	This bridge would be great for bikes riding into the forest from The Hub or Sycamore Cycles and would
Recommendations	5 11 5	provide a safe route to the Estatoe trail without riding on 276 or 280.
Multi-Use Path Recommendations	Davidson River Bridge	I am an avid rider and definitely believe a bridge there is needed for safety off the highway
Multi-Use Path	Davidson River Bridge	Currently there is no real way to connect to The Hub from the greenway.
Recommendations		The Hub attracts a lot of business, and divers have been known to get frustrated with bikers not using
		the greenway maybe not fully aware that there is not connection via the bike path to where the biker
		is trying to get to.

Multi-Use Path	Davidson River Bridge	This should be a priority. It is so dangerous trying to ride from town into the forest. Right now
Recommendations		Brevard/TC is investing lots into attracting tourists to ride the trails in PNF, but getting riders from
		town into the forest is a nightmare for everyonecyclists, drivers, businesses. It is a missing link to the
Multi Haa Dath	Davidson Birrar Brisler	existing infrastructure.
Multi-Use Path	Davidson River Bridge	We need this sooo bad. It sucks that I can't easily ride my bike to The Hub or other businesses there
Recommendations		when I'm so close. Running the gauntlet of the intersection now and with the future roundabout sucks. Add that bridge asap!!!
Multi-Use Path	Davidson River Bridge	Very needed
Recommendations	Davidson River Bridge	very needed
Multi-Use Path	Davidson River Bridge	Not pedestrian friendly, especially with children.
Recommendations	Davidoon mire. Diidge	The person and the second of t
Multi-Use Path	Davidson River Bridge	Will help keep bicycle and pedestrian traffic off of 276. This is very needed and will help alleviate
Recommendations		congestion and safety issues, especially on weekends.
Multi-Use Path	Davidson River Bridge	Only if it is a separate bridge for bikes/pedestrians.
Recommendations		
Multi-Use Path	East Brevard Links	Need to provide better bike and pedestrian paths along Neely Road.
Recommendations		
Multi-Use Path	East Brevard Links	We desperately need ped/bike infrastructure on Neely Rd.
Recommendations	5 . 5	
Multi-Use Path	East Brevard Links	Better have separation between vehicles and bikes.
Recommendations Multi-Use Bath	Fact Broward Links	Holos our town ho a logitimate hike sofe place
Multi-Use Path Recommendations	East Brevard Links	Helps our town be a legitimate bike safe place
Multi-Use Path	East Brevard Links	Yep!! Lots of friends and reasons to travel diagonally from Pisgah forest to the Gallimore Road area
Recommendations	Last brevara Links	Wilson Road traffic is getting too crazy. This is a wonderful alternative.
Multi-Use Path	East Brevard Links	NO, neither Chestnut Street, Neely Road nor Park View Drive!!!
Recommendations	2436 57 6747 4 277 110	Need to look at Elm Bend to Wilson Road!! Or better yet, new bypass!
Multi-Use Path	Ecusta Rail Trail	Top priority
Recommendations		
Multi-Use Path	Ecusta Rail Trail	This is no longer proposed but it happening. The county needs to get on board and work with the City
Recommendations		of Brevard.
Multi-Use Path	Ecusta Rail Trail	Yes!
Recommendations		
Multi-Use Path	Ecusta Rail Trail	Absolutely! This should be completed to the Henderson County line ASAP. This ties in with the existing
Recommendations		Brevard bike path and likewise, the Henderson County side will link with other trails, eventually toward
Multi Uso Dath	Fourte Pail Trail	Asheville, Saluda, and beyond. This is an absolute must for Transvivania County. This trail would eventually link to Hondersonville and
Multi-Use Path Recommendations	Ecusta Rail Trail	This is an absolute must for Transylvania County. This trail would eventually link to Hendersonville and beyond through ongoing trail connectivity.
Multi-Use Path	Ecusta Rail Trail	Looking forward to this community building trail!
Recommendations	2000ta Nan ITan	200 10 that to this community building truit.
Multi-Use Path	Ecusta Rail Trail	Get this done as #1 bike priority in Transylvania Co.
Recommendations		
Multi-Use Path	Ecusta Rail Trail	The Ecusta trail is a no brainer for Transylvania county and would not only boost the local economy,
Recommendations		but would provide access to many people to safely exercise and enjoy the outdoors.
Multi-Use Path	Ecusta Rail Trail	Rail trail is a huge positive trail option for people who may not feel comfortable taking the high risk to
Recommendations		ride on mountain bike trails or the road where cars are scary.
Multi-Use Path	Ecusta Rail Trail	This is one of the most important things we could do.
Recommendations		
Multi-Use Path	Ecusta Rail Trail	This needs to move faster and get done. I'd LOVE to see this be a packed gravel/crush and run surface
Recommendations		like the Virginia Creeper to provide a more natural experience. But if it's paved just make sure it's
Multi-Use Path	Lako Toyaway Trail	asphalt and not concreteconcrete is the worst!! Good idea, but WHO is going to ELIND this? That southern extension of the bike noth runs down an old
Recommendations	Lake Toxaway Trail	Good idea, but WHO is going to FUND this? That southern extension of the bike path runs down an old dirt road to the Indian Campsite in Gorges SP. This segment might get good use but better include
Recommendations		some parking since it is an out and back route as shown. The portions along US 64 could be useful if
		separated from vehicle traffic.
Multi-Use Path	Music Camp Road - link	
Recommendations	to Bracken Preserve	
Multi-Use Path	Music Camp Road - link	Currently there is pretty decent sidewalk. However, I do think it is a need, but lower on the list.
Recommendations	to Bracken Preserve	Most bikes use the road efficiently to go direct to Bracken or around to Catheys Creek.

Multi-Use Path	Music Camp Road - link	Good idea here.
Recommendations	to Bracken Preserve	
Multi-Use Path	Music Camp Road - link	With the recent purchase of additional land in the bracken preserve, it would be very wise to connect
Recommendations	to Bracken Preserve	it to the greenway
Multi-Use Path	Music Camp Road - link	yep!! Multi-use path would be awesome!! I ride a loop from my house behind the sports complex, up
Recommendations	to Bracken Preserve	Joel Branch, using the Stony Knob Connector and down through Bracken, often stopping at town
		breweries/eateries. 99% of this route is on bike path, trail, or closed gravel road. This is the only part
		where I'm forced to share the road with cars and it's slow because it's uphill.
Multi-Use Path		Would improve access to Pisgah via Bracken and vice versa as this is a popular mtn bike route,
Recommendations	to Bracken Preserve	especially for people that live in town and want to ride without driving to a trailhead. Will also improve access for families in town once the new Bracken trails are finished
Multi-Use Path	Music Camp Road - link	Too narrow, established residential!
Recommendations	to Bracken Preserve	
Multi-Use Path	New Greenway	Would help keep MTB traffic off of 276, I hope.
Recommendations	Crossing	
Multi-Use Path	New Greenway	already a bridge or two
Recommendations	Crossing	
Multi-Use Path	New Greenway	Already there
Recommendations	Crossing	
Multi-Use Path	New Greenway	Most mountain bikers starting from the forest entrance are ultimately making their way over to Avery
Recommendations	Crossing	Creek Rd. to get to single track trails. Right now there is no good way to get there safely without riding on 276 which can be dangerous and causes traffic congestion.
Multi-Use Path	New Greenway	YES! So many of the people who come to the forest come to ride trails that start from the Horse
Recommendations	Crossing	Stables. We need a safe way to get there from all of the parking that is located nearer the entrance of the forest.
Multi-Use Path	New Greenway	This would be the best new bridge to build over the river
Recommendations	Crossing	This would be the best new bridge to build over the river
Multi-Use Path	New Greenway	This is needed soooo badly to avoid needing to ride on 276. I dont really want to see bike lanes on 276
Recommendations	Crossing	as it would add more impervious surface and be dangerous to ride on. But as of now, you can ride through the campground and get so close to Avery Creek Road, but that last little hill is awful on 276. It would be so much nicer if there was a bike/ped bridge that accessed Avery Creek Road from the North
		Slope trail without ever needing to get on 276.
Multi-Use Path	New Greenway	This would be amazing to not have to pedal on 276 to access Avery Creek Rd. Would eliminate a lot of
Recommendations	Crossing	Mtn Bike traffic on 276. Also much safer with children en tow
Multi-Use Path	New Greenway	This would help eliminate dangerous bike traffic on 276 and allow for a safe crossing. Better for
Recommendations	Crossing	families and locals who ride bikes to the forest from their homes. Better for campers.
Multi-Use Path	New Greenway	Probably, but don't know enough about impact it would have.
Recommendations Multi-Use Path	Crossing South Brevard	I need more information on this.
Recommendations		Theed more information on this.
Multi-Use Path	Greenway South Brevard	Which design is shown on this map???
Recommendations	Greenway	which design is shown on this map: ::
Multi-Use Path	South Brevard	I think this plan is great because it utilizes the empty field across from the high school and creates a
Recommendations	Greenway	more direct route to downtown Brevard.
Multi-Use Path	South Brevard	This will help walkers and bikers get to the high school:)
Recommendations	Greenway	The state of the s
Multi-Use Path	South Brevard Links	I live on this side of town and commute to Pisgah forest by bike almost daily. This would be a great way
Recommendations		for me to safely get to the existing bike path.
Multi-Use Path	Sycamore Flats	Crossing the road is really dangerous as it is right now. This is definitely needed.
Recommendations	Recreational Area	
Multi-Use Path	Sycamore Flats	While I am in support of this, I am concerned about increased pedestrian traffic on the estatoe trail. It's
Recommendations	Recreational Area	a lovely narrow trail, that I do not want to see widened. I just wonder if it would be realistic to do the
		bridge AND add a path on the 276 side so we're adding users, but we're doubling the total
		walkable/rideable options and sort of maintaining the saturation.
Multi-Use Path	Sycamore Flats	Too crowded as it is. Better to make use further into forest, at Davidson River Campground area or
Recommendations	Recreational Area	alternative.
Multi-Use Path	US 276 (Greenville	Would help during many of the annual bike rides along these roads, I hope.
Recommendations	Hwy)	
Multi-Use Path	US 276 (Greenville	276 to Cedar Mountain desperately needs bike lanes. Soft shoulders at the very least!
Recommendations	Hwy)	

Multi-Use Path	US 276 (Greenville	Highly traffic area. I multi use would be so much safer. This would enable another route for so many
Recommendations	Hwy)	cars, bikes and hikers
Multi-Use Path	US 276 (Greenville	Lots of need for a bike lane up 276 and in Cedar Mountain proper. There is a huge amount of bike
Recommendations	Hwy)	traffic on the road.
Multi-Use Path	US 276 (Greenville	I can't tell what's intended herebike lanes, bike path. I'm assuming path since that seems like what
Recommendations	Hwy)	this is focused on. I 1000% support this. It's such a shame that there's no safe and relatively easy way
	**	to ride to Cedar Mountain and Dupont. I personally love riding through Cascade Lake or over Rich
		Mountain, but sometimes I just want to take the nice descent of 276 back into Brevard and it's really not safe.
Multi-Use Path	US 276 (Greenville	Stretch it to Morrow Landing future canoe access and then folks will bicycle shuttle the boat ride.
Recommendations	Hwy)	
Multi-Use Path	US 276 (Greenville	Narrow, very dangerous for drivers, bikers and walkers!!
Recommendations	Hwy)	
Multi-Use Path	US 64 (Old	Definitely should be part of the overall plan.
Recommendations	Hendersonville Hwy)	
Multi-Use Path	US 64 (Old	Wilson Road is dangerous for bicycles as it is. I'm glad this is being considered for improvement.
Recommendations	Hendersonville Hwy)	
Multi-Use Path	US 64 (Old	Absolutely, and thank you.
Recommendations	Hendersonville Hwy)	
Multi-Use Path	US 64 (Old	It's simple, this area is very much about riding bikes. So any bike path is great!!!
Recommendations	Hendersonville Hwy)	
Multi-Use Path	US 64 (Old	This would give lots of bikers a safe alternative to blocking traffic and slowing down big trucks that can
Recommendations	Hendersonville Hwy)	not pass as easily.
Multi-Use Path	US 64 (Old	There is no safe way to ride or walk this road as is. This would help connect these areas to the growing
Recommendations	Hendersonville Hwy)	town.
Multi-Use Path	US 64 (Old	the grades of this road and scenery are perfect for cyclists. However it's a little too much traffic at high
Recommendations	Hendersonville Hwy)	speed right now. A bike path would provide a direct shot from downtown to the Ecusta Trail and
		Davidson River. There's never enough path until you can get everywhere you can on roads!
Multi-Use Path	US 64 (Old	ONLY if additional separate lane for bikes & pedestrians, NO narrowing of current vehicle lanes!
Recommendations	Hendersonville Hwy)	

Set	Item	Comment
Bicycle Routes and	Avery Creek	Would help limit MTB traffic on 276 for cyclist going to Black Mountain loop.
Recommendations	Bridge	
Bicycle Routes and	Avery Creek	An actual bike lane is needed on 276.
Recommendations	•	
Bicycle Routes and	Avery Creek	Again. Big concerns about encouraging more bike traffic.
Recommendations	Bridge	
Bicycle Routes and	Avery Creek	This is very much needed to keep cyclists safe. The most popular trails in PNF start
Recommendations	Bridge	from the Horse stables area and Avery creek, yet it requires mountain bikes to ride
		on 276. I have had so many close calls riding on that road as people drive super fast
		on the road and are distracted looking around at the forest. A bridge would keep eveyrone safe.
Bicycle Routes and	Avery Creek	definitely build the avery creek bridge
Recommendations	•	
Bicycle Routes and	Avery Creek	Gotta do thiswould make cyclists and pedestrians exponentially safer.
Recommendations	Bridge	
Bicycle Routes and	Avery Creek	Yes, would make a much safer passable route into that section of forest to be
Recommendations	Bridge	easily utilized by bikers, runners, etc. and alleviate mtn bike traffic on 276
Bicycle Routes and	Avery Creek	Uncertain of impact.
Recommendations	Bridge	
Bicycle Routes and	Brevard to	there are less traffic'ed more rural ways to get there.
Recommendations	Rosman	
Bicycle Routes and	Brevard to	greenways between towns are amazing
Recommendations		,
Bicycle Routes and	Brevard to	Absolutely in favor of a multi-use path to Rosman.
Recommendations		
Bicycle Routes and	Davidson River	Need to take care to limit sediment intrusion into the river both during
Recommendations		construction and afterwards.

Bicycle Routes and		This one is a no brainer. Safety!
Recommendations	Bridge	
Bir da Bartana I	De Merce Pierre	VECLET AND A CONTRACT OF THE PROPERTY OF THE P
Bicycle Routes and Recommendations		YES! There are a few businesses, such as The Hub, that attract a ton of tourists and bikes. There is no current way to safely cross from these businesses into the forest
		or onto the Estatoe bike path. A bridge is VERY MUCH needed
Bicycle Routes and		this needs to be a top priority. More important than any of the other bridges. This
Recommendations	Bridge	would allow riders from the hub to avoid using the road much easier and more safely, coming and going.
Bicycle Routes and		Bridge is not safe on bikes or on foot, and definitely not with children with you.
Recommendations	Bridge	Would improve access to forest/intersection business if there was a way to cross separate from traffic.
Bicycle Routes and		Strictly bikes and pedestrians.
Recommendations	Bridge	
Bicycle Routes and	Fish Hatchery Rd	Need to take care to limit sediment intrusion into the river both during
Recommendations		construction and afterwards.
Bicycle Routes and	Fish Hatchery Rd	I don't see the need to pave the remainder of Fish Hatchery Rd. It would only
Recommendations		increase the speed at which vehicles (and now side by sides) drive on these roads.
· ·	Fish Hatchery Rd	Important to have another trail/road out of the forest
Recommendations		
	Fish Hatchery Rd	This is a great gravel road. Keep it that way.
Recommendations		
Bicycle Routes and	Fish Hatchery Rd	DO NOT PAVE THIS ROAD!!!!!! I dont care how big the shoulder is, you're going to
Recommendations		make a very safe cycling route exponentially more unsafe. I'm also sick of reading about "paved shoulders." If you have to pave a shoulder, make it a REAL bike lane
		so drivers know we belong. Also, you must maintain lanes and shoulders if you are suggesting they are "for bikes." DO NOT PAVE THIS ROAD!!!
Bicycle Routes and	Fish Hatchery Rd	Big yes, major thorough-way in the forest and popular for bike routes, Art Loeb
Recommendations		access at Gloucester Gap, etc. also ideal for Balsam Grove residents to get to town efficiantly.
Bicycle Routes and		Again, more info needed. Amount of legwork on each side to be considered.
Recommendations	Greenway	

Bicycle Routes and Recommendations		The more off road bike trails the safer it will be. The control times when one can ride on roads the safer it will be . Bikes should be registered or licensed and funds from this used for trail costs.
Bicycle Routes and Recommendations		Would tie existing downtown bike path to Gallimore rd multi use path
Bicycle Routes and Recommendations		NOT BROAD STREET, and NOT CALDWELL STREET!
Bicycle Routes and Recommendations		Really would like to see a path on the 276 side in addition to this bridge.
Bicycle Routes and Recommendations		Too congested; would have negative impact on visitors. There is a bridge a little further up (before Davidson River Campground) and you are proposing bridge toward highway intersection. Spare the ambiance of Sycamore Flats - please!
Bicycle Routes and Recommendations	US 64 - Rosman	As a viable project, either depending on cost would be acceptable.
Bicycle Routes and Recommendations	US 64 - Rosman	Biking is bringing in lots of tourists, let's make it safer and easier for them to come enjoy themselves and spend their money in our small towns:)
Bicycle Routes and Recommendations	US 64 - Rosman	A separate multi use path would make me feel much safer riding near that road. The speeds on that road make even a bike lane too dangerous. People fly down it, often times, distracted driving and weaving, and an unprotected bike lane (or shoulder) will leave cyclists too vulnerable.
Bicycle Routes and Recommendations	US 64 - Rosman	Uncertain

Set	ltem	Comment
Sidewalk	Downtown	Connectivity between Main Street and the King Street District along Caldwell and an added crosswalk at King Street and
Recomme ndations	Brevard	improved sidewalks along King Street (I realize this is a city road).
Sidewalk Recomme ndations	Downtown Brevard	Cross Main at Broad is dangerous as pedestrians start walking as cars are attempting to turn. I think there should be NO turns on red and the "walk" signs should not be lit while traffic may be trying to turn left.
Sidewalk Recomme ndations	Downtown Brevard	Many current sidewalks need attention. And not just an 'add' here and there that looks hodge podgy. There are residential areas that are back off Whitmire and Tinsley that are in need of maintenance and new sidewalks; for the narrow roads.
Sidewalk Recomme ndations	Downtown Brevard	need to continue connecting bike pathespecially around Brevard College, Ingles, and north also need to connect the bike path to the community pool!!
Sidewalk Recomme ndations	Downtown Brevard	A sidewalk is desperately needed in McLean and Fisher Road! This would help around the bike path and Middle School.
Sidewalk Recomme ndations	Downtown Brevard	Absolutely x 10!
Sidewalk Recomme ndations	North Brevard	Please add a HAWK crossing at ecusta brewery and the overflow parking across the street. Its dangerous at night especially
Sidewalk Recomme ndations	North Brevard	Anything to make it safer for peds and bikes to cross this main intersection. It seems the new markings on the Ecusta Road round-a-bout are working well.
Sidewalk Recomme ndations	North Brevard	This area is vital for sidewalks/maybe even some overpass sidewalks. Many hikers would love to be able to walk to the retail stores available on all 4 corners.
Sidewalk Recomme ndations	North Brevard	There is a lot of foot traffic in the intersection of HW 64/276/280. There are currently absolutely zero sidewalks or pedestrian crossings making it very dangerous.
Sidewalk Recomme ndations	North Brevard	If people can walk along this section, businesses will have a lot more opportunities to see more customers
Sidewalk Recomme ndations	North Brevard	Any connections from the business that bring in locals and tourists from the northern end of the county into the city center (proper or otherwise) will help business interests and those of us that live in Transylvania County).
Sidewalk Recomme ndations	North Brevard	The forest is a huge hub for locals and tourists alike. Having a safe way for people to get around on foot is much needed.
Sidewalk Recomme ndations	North Brevard	need pedestrian connections from Walmart area to the current bike path that ends on the other side of the bridge. also need to improve the bike path trail crossing by Habitat Restore. Cars/trucks do not stop for peds, which is VERY DANGEROUS!! also need signage for cars/trucks to stop for peds on the new roundabout. also need to add a splash pad near Jameson's Joy playground

Sidewalk Recomme ndations	North Brevard	Probably, as foot traffic is increasing and safety is decreasing!
Sidewalk Recomme ndations	Rosman	Sidewalks are needed for safety.
Sidewalk Recomme ndations	Rosman	Possibly. Estimated usage????
Sidewalk Recomme ndations	Rosman	While needed, not as needed as higher traffic areas
Sidewalk Recomme ndations	Rosman	We need to connect Rosman to downtown Brevard. This opens up for more lodging outside of town (ie: guests can bike in rather than drive)
Sidewalk Recomme ndations	South Brevard	we need a sidewalk on Miner St
Sidewalk Recomme ndations	South Brevard	i think a multi use is preferred from this point south.
Sidewalk Recomme ndations		Sidewalk on Silversteen would be a huge improvement for the safety of pedestrians. A review of existing sidewalk in this area would be great too. Many existing sidewalks are disconnected and have areas where they disappear and then re-appear further down the road, often on the other side of the street. There should also be more crosswalks added to Caldwell and Broad so residents can more safely cross town to access important services like the Library, County Tax Office, Election Center, etc.
Sidewalk Recomme ndations	South Brevard	Adding sidewalks on Silversteen Drive, Carolina Ave and Cashiers Valley road will make it safer for pedestrians walking to town. Blind curves and narrow roads currently make it very dangerous.
Sidewalk Recomme ndations		Please make it as easy as possible for people to visit from out of town, walk through our community, and spend their money while enjoying themselves:)
Sidewalk Recomme ndations		More sidewalks. They just seem to disappear and leave pedestrians in the middle of busy streets with no safe way to keep walking.
Sidewalk Recomme ndations		Absolutely!
Sidewalk Recomme ndations	South East Brevard	Consider extending the Elm Bend sidewalk from Delphia Drive out to the city limits.
Sidewalk Recomme ndations	South East Brevard	The Gallomore is pretty good, but probably some extentions off of it is needed.

Sidewalk Recomme ndations	South East Brevard	Neely Rd. Needs ped/bike infrastructure.
Sidewalk Recomme ndations	South East Brevard	Sidewalks are badly needed along the remainder of Park Avenue and Neely Road. It is a very dangerous place to try to walk, yet there are lots of residences along the way needing safe access to downtown and Brevard college
Sidewalk Recomme ndations	South East Brevard	Absolutely!

Set	Item	Comment
		Haven't you already ruined this street? Possibly fixing it back to 2 lane would make sense
Roads and Highways Recommendations	Caldwell St (US 64)	No. Modernization impacts the local scenic beauty forever. That is why we live here.
Roads and Highways Recommendations	Caldwell St (US 64)	Bike lanes and continuous sidewalks are very much needed here!
Roads and Highways Recommendations	Caldwell St (US 64)	do not need wider roads and more pavement!!! spend money building bike paths, sidewalks, and simple paving.
Roads and Highways Recommendations	Caldwell St (US 64)	Stoplight and turning lane needed to the entrance of Food Lion shopping center. More space also needed on curve just past shopping center
Roads and Highways Recommendations	Caldwell Street	I would like to see reduced speed limits on Caldwell St and better access for cyclists and pedestrians. I would even suggest removing a lane of traffic and adding a dedicated bike lane.
Roads and Highways Recommendations	Caldwell Street	Caldwell street is a mess. The road is to narrow for 3 lane traffic. The road needs to be returned to 2 lane with turn lane in the center.
Roads and Highways Recommendations	Caldwell Street	No details available on survey website. Hard to turn down improvements of any sort on Caldwell St. Not sure how you'll ADD "multimodal" assets to this road without widening it which will set off a firestorm from the folks living along or having businesses on this road. Good luck.
Roads and Highways Recommendations	Caldwell Street	Not enough information to say
Roads and Highways Recommendations	Caldwell Street	Likely, but there are no details available thru this survey to determine that.
Roads and Highways Recommendations	Caldwell Street	No. Modernization impacts the local scenic beauty forever. That is why we live here. Why fix what is not broke?
Roads and Highways Recommendations	Caldwell Street	Shorten the length of time at traffic lights to cross Caldwell St (on Main, Jordan St, etc.). Painful to try to cross town due to how long the traffic lights take!
Roads and Highways Recommendations	Caldwell Street	we need more traffic calming measures. it is notorious for being driven way too fast.
Roads and Highways Recommendations	Carolina Ave	No. Modernization impacts the local scenic beauty forever. That is why we live here.
Roads and Highways Recommendations	Carolina Ave	Do not need wider roads and more pavement!!!
Roads and Highways Recommendations	Carolina Ave	this street is a major pedestrian thoroughfare and before anything, we need sidewalks.
Roads and Highways Recommendations	Country Club Rd	Very needed
Roads and Highways Recommendations	Country Club Rd	Only if bike lanes are included
Roads and Highways Recommendations	Country Club Rd	I'll soon live off of S. Countryclub. It is heavily used by bikes that are impossible to pass due to visibility. The steep grade slows us all down significantly. Wider roads would/should help.
Roads and Highways Recommendations	Country Club Rd	No. Modernization impacts the local scenic beauty forever. That is why we live here.
Roads and Highways Recommendations	Country Club Rd	Please add bike lane!

Roads and Highways Country Club Rd Recommendations	I do not want to widen the road. I do not want to increase impervious surfaces in a floodplain. Bike lanes/shoulders are full of debris and really dont protect you, especially if a wider roadway results in higher speeds. I also do not want to mess with the 2-lane aesthetic. We need to prepare drivers for the road, not prepare the road for drivers. Spend the money elsewhere
Roads and Highways Country Club Rd Recommendations	bike lane.
Roads and Highways Crab Creek Rd Recommendations	As long as natural beauty maintained and all environmental impact concerns addressed.
Roads and Highways Crab Creek Rd Recommendations	Shoulders are much needed along Crab Creek Rd. to provide safer travel for cyclists riding in and out of Dupont forest.
Roads and Highways Crab Creek Rd Recommendations	I do not want to see crab creek widened, increasing impervious surface area in the floodplain. I support elevating parts of it at the current width. If you do widen the road, make sure to do REAL bike lanes, not just shoulders. Shoulders are full of crap and do nothing to educate drivers that cyclists belong. I do not want to lose the narrow 2-lane aesthetic of this road.
Roads and Highways East Fork Rd Recommendations	Need to take care to limit sediment intrusion into the river both during construction and afterwards.
Roads and Highways East Fork Rd Recommendations	Modernization impacts the local scenic beauty forever.
Roads and Highways East Fork Rd Recommendations	I do not support any increased impervious surface area. We dont need wider laneswe need to force drivers to be good enough at navigating the lanes as they are. I do not support any straightening or improving sightlines as it destroys the aesthetic and nature unecessarily.
Roads and Highways Ecusta Rd Recommendations	A lot of walkers and bikers on this stretch
Roads and Highways Ecusta Rd Recommendations	complete the street. It is great where the greenway trail is but that needs to be extended
Roads and Highways Ecusta Rd Recommendations	DO NOT widen Ecusta without LEGITIMATE bike lanes or a parallel paved path. Shoulders are full of crap and debris and do not signal to drivers that cyclists belong on the road.
Roads and Highways Elm Bend Rd Recommendations	No. Modernization impacts the local scenic beauty forever. That is why we live here.
Roads and Highways Elm Bend Rd Recommendations	I do not want to widen the road. I do not want to increase impervious surfaces in a floodplain. Bike lanes/shoulders are full of debris and really dont protect you, especially if a wider roadway results in higher speeds. I also do not want to mess with the 2-lane aesthetic. We need to prepare drivers for the road, not prepare the road for drivers. If you must widen it though, make the shoulders REAL bike lanes!! You have to tell drivers that cyclists belong there.
Roads and Highways Everett Rd Recommendations	Beautiful as is. Maintenance only
Roads and Highways Everett Rd Recommendations	This is a quite narrow road that is a common local cut through to Dupont and Hendersonville. There are often bikes on this road, with no shoulder. This would be a great improvement, especially since NC has this road on a state-endorsed bike route.
Roads and Highways Everett Rd Recommendations	I do not want to widen the road, therefore increasing speeds on a primary cycling route. Bike lanes/shoulders are full of debris and really dont protect you, especially if a wider roadway results in higher speeds. I also do not want to mess with the 2-lane aesthetic. We need to prepare drivers for the road, not prepare the road for drivers.
Roads and Highways Everett Rd Recommendations	needs bike lanes instead of wider vehicle lane
Roads and Highways Fish Hatchery Rd Recommendations	Need to take care to limit sediment intrusion into the river both during construction and afterwards.
Roads and Highways Fish Hatchery Rd Recommendations	Closer still to essential natural resources. Maintenance only.

Roads and Highways Recommendations	Fish Hatchery Rd	I hope bike lane will be included! There are often bicyclists on this road and it isn't currently safe for bicyclists.
Roads and Highways Recommendations	Fish Hatchery Rd	This should be low priority. This is fine as a gravel road and low traffic when opened.
Roads and Highways Recommendations	Fish Hatchery Rd	Not sure of volume of traffic warrants updates on this road or not. Don't use it enough to know, but since it isn't a main thoroughfare, doesn't seem as important as other projects.
Roads and Highways Recommendations	Fish Hatchery Rd	DO NOT PAVE THIS ROAD!! This is a wonderful wilderness experience by bike or car. We dont need to increase traffic nor do we need to create more impervious surfaces. If you pave this road, you essentially take away a safe cycling corridor by dramatically increasing traffic. As for the paved section, I also do not want to see it widened. Don't increase the impervious surface area, increase speeds, or ruin the aesthetic. Waste of money.
Roads and Highways Recommendations	French Broad Street	No. Modernization impacts the local scenic beauty forever. That is why we live here.
Roads and Highways Recommendations	Gallimore Rd	This could be delayed. Needs here not as great as other areas.
Roads and Highways Recommendations	Gallimore Rd	No. Modernization impacts the local scenic beauty forever. That is why we live here.
Roads and Highways Recommendations		The photo provided for this project is not on Gallimore Road. How can you possibly increase the lane width, and provide paved shoulders, with the existing multiuse path that runs right beside Gallimore Road? I don't see how this is possible.
General Comment	General Comment	Please add bike lane! This could be a very useful route for those using bicycles. Currently hazardous for bicyclists.
Roads and Highways Recommendations	Green Rd	Flood issues will make this a very expensive project. Green RD sees light travel.
Roads and Highways Recommendations	Green Rd	No. Modernization impacts the local scenic beauty forever. That is why we live here.
Roads and Highways Recommendations	Island Ford Road and Pole Miller Road	Flood issues at the French Broad access happen 4-5 times per year.
Roads and Highways Recommendations	Island Ford Road and Pole Miller Road	No. Modernization impacts the local scenic beauty forever. That is why we live here.
Roads and Highways Recommendations	Island Ford Road and Pole Miller Road	Bike lanes please!
Roads and Highways Recommendations	Island Ford Road and Pole Miller Road	Not enough traffic. I do not want to widen the road. I do not want to increase impervious surfaces in a floodplain. Bike lanes/shoulders are full of debris and really dont protect you, especially if a wider roadway results in higher speeds. I also do not want to mess with the 2-lane aesthetic. We need to prepare drivers for the road, not prepare the road for drivers.
Roads and Highways Recommendations	Macedonia Church Rd	Modernization impacts the local scenic beauty forever.
Roads and Highways Recommendations	McLean Rd	No. Modernization impacts the local scenic beauty forever. That is why we live here.
Roads and Highways Recommendations	NC 215	Modernization impacts the local scenic beauty forever.
Roads and Highways Recommendations	NC 215	This is a popular route for cyclists, drivers to get up to the parkway. It is very narrow and windy and the lack of shoulder makes cyclists very vulnerable to cars. A shoulder for bikes is absolutely a neccessity.
Roads and Highways Recommendations	NC 215	Absolutely do not support this. There is not enough traffic to justify. I do not agree that we always need wider lanes for drivers. Force drivers to be better or avoid roads they dont like because of narrowness. I dont want to see straightening or clearing sightlines because it ruins the aesthetic and destroys nature unnecessarily. I do not want to see any additional paved surface area that will negatively impact rivers and streams.

Roads and Highways NC 215 Recommendations	needs bike lanes.
Roads and Highways NC 215 Recommendations	Uncertain. Probably particularly difficult sections.
Roads and Highways NC 280 Recommendations	No turning lane, are you crazy!!!!
Roads and Highways NC 280 Recommendations	I hope "multiuse path" means bike lane!!
Roads and Highways NC 280 Recommendations	This project is needed!!! 280 is such a dangerous road as is. People drive so fast on this road, with only a thin line of paint between oncoming traffic. It is also the only road that connects directly to Mills River, yet is absolutely unsafe for peds/bikes (I see both on the road, probably out of lack of transpo options). A separate multi use path and a divider are so important and needed!
Roads and Highways NC 280 Recommendations	Of all the projects I have seen I think this is one of the best and most important. Adding cycling connectivity via a multi-use path to the forest service road with Turkey pen trailhead would have a HUGE positive impact by making the Turkey pen trail itself much more realistic for more people to ride or hike, making a solid loop to rival other popular loops in the area. I think this could reduce some traffic at the black mountain and avery creek trailheads and spread people out more.
Roads and Highways NC 280 Recommendations	With greenery especially trees but bushes, flower too
Roads and Highways NC 281 Recommendations	Not that much traffic on that road and nice to keep some roads nice and country
Roads and Highways NC 281 Recommendations	Modernization impacts the local scenic beauty forever.
Roads and Highways NC 281 Recommendations	We do not need MORE pavement!!! The road is fine and impervious surfaces are not going to help runoff, flooding, pollution. We need to prepare drivers for the road, not the road for the drivers.
Roads and Highways Neely Rd Recommendations	Definitely need for both bike and pedestrian safety.
Roads and Highways Neely Rd Recommendations	Maybe a bike lane?
Roads and Highways Neely Rd Recommendations	No. Modernization impacts the local scenic beauty forever. That is why we live here.
Roads and Highways Neely Rd Recommendations	Please add bike lane for access to shopping and the existing multi-use path and Brevard Middle School.
Roads and Highways Neely Rd Recommendations	This is very much needed as a route for the east side of Brevard!
Roads and Highways Neely Rd Recommendations	I am a resident of the Brookside subdivision on Bungalow Way. We have had several accidents along Neely Road due to its curves and the recent speed change sign from 35 to 25 is frequently ignored. Rerouting to minimize curves would help. It is too dangerous to walk along, so a sidewalk is sorely needed.
Roads and Highways Neely Rd Recommendations	This project is needed, but more limited in scope than its description, or at least phased-in, since the "future year" is 2045! Those of us who live along Neely Road on Bungalow Way need some near-term relief from the frequent accidents near our subdivision and the inability to safely walk or bike along the road.
Roads and Highways Neely Rd Recommendations	This project is sorely needed, but more limited in scope than its description, or at least phased-in. Those of us who live along Neely Road on Bungalow Way need some near-term relief from the frequent accidents near our subdivision and the inability to safely walk or bike along the road.
Roads and Highways Neely Rd Recommendations	There have been multiple car wrecks at the bend in the road by the waste treatment center. At a minimum a guard rail should be installed and a sidewalk.

secommendations such as the commendations su			
Noods and Highways North Broad Recommendations Street (US 64) Speeds should be reduces for pedestrian safety, more cross-walks added, and possibly close one lane and Recommendations Street (US 64) Speeds should be reduces for pedestrian safety, more cross-walks added, and possibly close one lane and Recommendations Street (US 64) Should be reduced the land of the multiple intersections had seem to seem and Highways North Broad Recommendations Street (US 64) No. Modernization impacts the local scenic beauty forever. That is why we live here. Recommendations Street (US 64) No. Modernization impacts the local scenic beauty forever. That is why we live here. Recommendations Street (US 64) No. Modernization impacts the local scenic beauty forever. That is why we live here. Recommendations Street (US 64) No. Modernization impacts the local scenic beauty forever. That is why we live here. Recommendations Street (US 64) No. Modernization impacts the local scenic beauty forever. That is why we live here. Recommendations Street (US 64) No. Modernization impacts the local scenic beauty forever. That is why we live here. Recommendations Street (US 64) No. Modernization impacts the local scenic beauty forever. That is why we live here. Recommendations Street (US 64) No. Modernization impacts the local scenic beauty forever. That is why we live here. Recommendations Street (US 64) No. Modernization impacts the local scenic beauty forever. That is why we live here. Recommendations Street (US 64) No. Modernization impacts the local scenic beauty forever. That is why we live here. Recommendations Street (US 64) No. Modernization impacts the local scenic beauty forever. That is why we live here. Recommendations Street (US 64) No. Modernization impacts the local scenic beauty forever. That is why we live here. Recommendations Street (US 64) No. Modernization impacts the local scenic beauty forever. That is why we live here. Recommendations Street (US 64) No. Modernization impacts the local scenic beauty forever. Rec	Roads and Highways Recommendations	Neely Rd	not want to mess with the 2-lane aesthetic. We need to prepare drivers for the road, not prepare the road for drivers. If you must widen it though make the shoulders REAL bike lanes! You have to tell drivers that cyclists
Accommendations Street (US 64) Convert it to a dedicated bike lave. Alloads and Highways North Broad Recommendations Street (US 64) There are too many intersections along this stretch of road which cause tons of congestion and accidents. As a bike commune that uses the Brevard greenway daily, this stretch of bike path is the most dangerous due to the multiple intersections that it crosses. No. Modernization impacts the local scenic beauty forever. That is why we live here. This road desperately needs sidewalks and CROSSWALKS, Pedestrians are forced into really dangerous situations with highspeed vehicles, because there is no where for them to walk and cross. The same goes for bikes. I am only saying we need this proj because the bike path in this area sucks. The connection has a sidewalk section which is terrible, bumpy and the driver warnings are not enough. I'm fully supportive of increased cycling infrastructure in the corridor though I am very skeptical about bike lanes with the Custa/Davidson River Conn intersection. There are so many driveways here—you need MAJOR efforts to alert drivers. All dads and Highways Did Henderson Recommendations Hwy All dads and Highways Did Recommendations Hwy All dads and Highways Did Recommendations Hwy All dads and Highways Pickens Hwy (US	Roads and Highways Recommendations	Neely Rd	No way!! And NOT Park View!!
Ale commendations Street (US 64) be kee commendation in the multiple intersections that it crosses. No. Modernization impacts the local scenic beauty forever. That is why we live here. No. Modernization impacts the local scenic beauty forever. That is why we live here. No. Modernization impacts the local scenic beauty forever. That is why we live here. This road desperately needs sidewalks and CROSSWALKS. Pedestrians are forced into really dangerous situations with highspeed vehicles, because there is no where for them to walk and cross. The same goes for bikes. I am only sayring we need this proj because the bike path in this area sucks. The connection has a sidewalk section which is terrible, bumpy and the driver warnings are not enough. I'mlly supportive of increased vociling infrastructure in the corridor though Jam wery septical about bike lanes with the roundabouts since NCDOT already messed up the implementation of bike lanes at the Ecusta/Davidson River Conn intersection. There are so many driveways here—you need MAJOR efforts to alert drivers. No. Modernization impacts the local scenic beauty forever. That is why we live here. No. Modernization impacts the local scenic beauty forever. That is why we live here. No. Modernization impacts the local scenic beauty forever. That is why we live here. No. Modernization impacts the local scenic beauty forever. That is why we live here. No. Modernization impacts the local scenic beauty forever. That is why we live here. No. Modernization impacts the local scenic beauty forever. That is why we live here. No. Modernization impacts the local scenic beauty forever. That is why we live here. No. Modernization impacts the local scenic beauty forever. That is why we live here. No. Modernization impacts the local scenic beauty forever. That is why we live here. No. Modernization impacts the local scenic beauty forever. No. Modernization impacts the local scenic beauty forever. No. Modernization impacts the local scenic beauty forever. No. Modernization	Roads and Highways Recommendations		
Recommendations Street (US 64) Roads and Highways North Broad Recommendations Street (US 64) This road desperately needs sidewalks and CROSSWALKS. Pedestrians are forced into really dangerous situations with highspeed vehicles, because there is no where for them to walk and cross. The same goes for bikes. Street (US 64) This road desperately needs sidewalks and CROSSWALKS. Pedestrians are forced into really dangerous situations with highspeed vehicles, because there is no where for them to walk and cross. The same goes for bikes. Street (US 64) This road desperately needs sidewalks and CROSSWALKS. Pedestrians are forced into really dangerous situations with highspeed vehicles, because there is no where for them to walk and cross. The same goes for bikes. Street (US 64) This is a more heavily traveled road that could use some updates. More width to work with. This is a more heavily traveled road that could use some updates. More width to work with. No. Modernization impacts the local scenic beauty forever. That is why we live here. Here the commendations highways old Henderson Recommendations The commendations highways old Henderson Recommendations This is a more heavily traveled road that could use some updates. More width to work with. This is a more heavily traveled road that could use some updates. More width to work with. This is a more heavily traveled road that could use some updates. More width to work with. This is a more heavily traveled road that could use some updates. More width to work with. The rear as on any driveways here—you need MAJOR efforts to allert drivers. This is a more heavily traveled road that could use some updates. More width to work with. This is a more heavily traveled road that could use some updates. More width to work with. This is a more heavily traveled road that could use some updates. More width to work with. This is a more heavily traveled road that could use some updates. More width to work with the case wide width to work with the case width to work w	Roads and Highways Recommendations		a bike commuter that uses the Brevard greenway daily, this stretch of bike path is the most dangerous due to
Recommendations Street (US 64) situations with highspeed vehicles, because there is no where for them to walk and cross. The same goes for bikes. Street (US 64) Street	Roads and Highways Recommendations		No. Modernization impacts the local scenic beauty forever. That is why we live here.
section which is terrible, bumpy and the driver warnings are not enough. I'm fully supportive of increased cycling infrastructure in the corridor though I am very skepticial about bike lanes w/ the roundabouts since NCDCT already messed up the implementation of bike lanes at the Ecusta/Pavidson River Conn intersection. There are so many driveways here—you need MAIOR efforts to alert drivers. This is a more heavily traveled road that could use some updates. More width to work with. No. Modernization impacts the local scenic beauty forever. That is why we live here. Recommendations will not need shoulders when the Ecusta trail is done. I do not want to deviate from the 2-lane aesthetic or increase impervious surfaces in the flood plain. Cyclists will not need shoulders when the Ecusta trail is done. Must add a bike lane, sidewalks would be nice too Must add a bike lane, sidewalks would be nice too Must add a bike lane, sidewalks would be nice too Must add a bike lane, sidewalks would be nice too Must add a bike lane, sidewalks would be nice too Hwy - Brevard I do not want to widen the road. Visibility on this road is about as good as it gets. I do not want to increase impervious surfaces and really dont protect you, especially if a wider roadway results in higher speeds. I also do not want to mess with the 2-lane aesthetic. We need to prepare drivers for the road, not prepare the road for drivers. The memorations where the condition in pacts the local scenic beauty forever. We need to prepare drivers for the road, not prepare the road for drivers. The multiuse path memtioned in recommendations is critical, this is a major pedestrian and bicycle thoroughfare We need to prepare drivers for the road, not prepare the road for drivers. The multiuse path memtioned in recommendations is critical, this is a major pedestrian and bicycle thoroughfare Modernization impacts the local scenic beauty forever. Recommendations Recommendations Prices Hwy (US Modernization impacts the local scenic beauty forever.	Roads and Highways Recommendations		situations with highspeed vehicles, because there is no where for them to walk and cross. The same goes for
Recommendations Hwy Recommend	Roads and Highways Recommendations		section which is terrible, bumpy and the driver warnings are not enough. I'm fully supportive of increased cycling infrastructure in the corridor though I am very skeptical about bike lanes w/ the roundabouts since NCDOT already messed up the implementation of bike lanes at the Ecusta/Davidson River Conn intersecton.
Recommendations Hwy Roads and Highways Old Henderson Hwy - Brevard Roads and Highways Old Roamsn Hwy Roads and Highways Pickens Hwy (US Roads and Highways Pic	Roads and Highways Recommendations		This is a more heavily traveled road that could use some updates. More width to work with.
Recommendations Hwy will not need shoulders when the Ecusta trail is done. Recommendations Hwy Roads and Highways Old Henderson Hwy - Brevard Eccommendations Eccommendations Hwy - Brevard Eccommendations Eccommendations Hwy - Brevard Eccommendations Ecco			No. Modernization impacts the local scenic beauty forever. That is why we live here.
Recommendations Hwy Roads and Highways Recommendations Hwy Roads and Highways Old Henderson Hwy - Brevard Recommendations Recomm	Roads and Highways Recommendations		
Recommendations Hwy Roads and Highways Old Henderson Hwy - Brevard Execommendations Execute Execute Execute Execute Ex	Roads and Highways Recommendations		Must add a bike lane, sidewalks would be nice too
impervious surfaces in a floodplain. Bike lanes/shoulders are full of debris and really dont protect you, especially if a wider roadway results in higher speeds. I also do not want to mess with the 2-lane aesthetic. We need to prepare drivers for the road, not prepare the road for drivers. Roads and Highways Old Henderson Hwy - Brevard thoroughfare the multiuse path mentioned in recommendations is critical. this is a major pedestrian and bicycle thoroughfare Roads and Highways Recommendations Roads and Highways Recommendations Roads and Highways Pickens Hwy (US Recommendations R	Roads and Highways Recommendations		needs bike infrastructure>wider car infrastructure
Recommendations Hwy - Brevard thoroughfare Roads and Highways Recommendations Roads and Highways Old Rosman Hwy Not enough traffic. Dont need more impervious surface area. Spend money elsewhere. Roads and Highways Pickens Hwy (US Recommendations Roads and Highways Pickens Hwy (US Safe shoulders are needed for both hikers and fisherman walking to connect trails and bikers who are	Roads and Highways Recommendations		impervious surfaces in a floodplain. Bike lanes/shoulders are full of debris and really dont protect you, especially if a wider roadway results in higher speeds. I also do not want to mess with the 2-lane aesthetic.
Roads and Highways Old Rosman Hwy Not enough traffic. Dont need more impervious surface area. Spend money elsewhere. Roads and Highways Pickens Hwy (US Recommendations 178) Dont widen roads, making this faster and more dangerous. Straightening the road or removing hills/vegetation for sightlines ruins the natural feel, scenery and again, increases speeds without requiring drivers to be more skilled. It needs paving. Start there. Roads and Highways Pisgah Hwy (US Safe shoulders are needed for both hikers and fisherman walking to connect trails and bikers who are	Roads and Highways Recommendations		
Roads and Highways Pickens Hwy (US Recommendations 178) Roads and Highways Pickens Hwy (US Dont widen roads, making this faster and more dangerous. Straightening the road or removing hills/vegetation for sightlines ruins the natural feel, scenery and again, increases speeds without requiring drivers to be more skilled. It needs paving. Start there. Roads and Highways Pisgah Hwy (US Safe shoulders are needed for both hikers and fisherman walking to connect trails and bikers who are	Roads and Highways Recommendations	Old Rosman Hwy	Modernization impacts the local scenic beauty forever.
Recommendations 178) Roads and Highways Pickens Hwy (US Dont widen roads, making this faster and more dangerous. Straightening the road or removing hills/vegetation for sightlines ruins the natural feel, scenery and again, increases speeds without requiring drivers to be more skilled. It needs paving. Start there. Roads and Highways Pisgah Hwy (US Safe shoulders are needed for both hikers and fisherman walking to connect trails and bikers who are	Roads and Highways Recommendations	Old Rosman Hwy	Not enough traffic. Dont need more impervious surface area. Spend money elsewhere.
Recommendations 178) hills/vegetation for sightlines ruins the natural feel, scenery and again, increases speeds without requiring drivers to be more skilled. It needs paving. Start there. Roads and Highways Pisgah Hwy (US Safe shoulders are needed for both hikers and fisherman walking to connect trails and bikers who are			Modernization impacts the local scenic beauty forever.
Roads and Highways Pisgah Hwy (US Safe shoulders are needed for both hikers and fisherman walking to connect trails and bikers who are			hills/vegetation for sightlines ruins the natural feel, scenery and again, increases speeds without requiring
			Safe shoulders are needed for both hikers and fisherman walking to connect trails and bikers who are

Roads and Highways Recommendations	Pisgah Hwy (US 276)	Every road should have a plan to build a bike lane in the county considering the number of bikers who live/work and use the roadways and those folks visiting.
Roads and Highways Recommendations	Pisgah Hwy (US 276)	Not sure about widening this stretch. It's beautiful as it is. Close to water. I'm a no on this one. Maintenance great though
Roads and Highways Recommendations	Pisgah Hwy (US 276)	This is so needed, specifically the shoulder "bike lane". It would be even better if the bike shoulder had a divider separating it, protecting riders from the roads. Most drivers are distracted in the forest taking in the beauty of the surroundings, and it can be quite scary as a cyclists mixing with these drivers.
Roads and Highways Recommendations	Pisgah Hwy (US 276)	Lack of well marked road makes it difficult/dangerous to travel after dark. Would be great to see improvements on this popular road.
Roads and Highways Recommendations	Pisgah Hwy (US 276)	I do not want to see 276 widened. I do not want to lose the aesthetic of a 2-lane road nor do I think more impervious surfaces are good for water quality. The speed is just too high for cars already with a lot of cyclists. We dont need to make it easier to speed. Also, despite what you'll hear, the traffic is NOT that bad. The new roundabout should alleviate current backups, and a bike path would reduce vehicle trips into the frontcountry trailheads.
Roads and Highways Recommendations	Railroad Avenue Extension	Definitely!!
Roads and Highways Recommendations	Railroad Avenue Extension	Making the roads more accessible for families and children to get to school is so important!
Roads and Highways Recommendations	Railroad Avenue Extension	Bike lane connectivity and spreading out the traffic from the congested area in front of Ingles are the reasons I support this.
Roads and Highways Recommendations	US 276	276 is heavily trafficked and desperately needs soft shoulders and bike lanes.
Roads and Highways Recommendations	US 276	Only if the 5' shoulder are bike lanes
Roads and Highways Recommendations	US 276	No. Modernization impacts the local scenic beauty forever. That is why we live here.
Roads and Highways Recommendations	US 276	No. Modernization impacts the local scenic beauty forever. That is why we live here.
Roads and Highways Recommendations	US 276	Bike lane please!!
Roads and Highways Recommendations	US 276	PLEASE PLEASE PLEASE add the multiuse path to protect cyclists and pedestrians.
Roads and Highways Recommendations	US 276	The photo provided is not on US 276. Same for the photo provided for the Gallimore Road and Neely road projects. Why provide photos that are not on the subject roads?
Roads and Highways Recommendations	US 276	I do not want to widen the road. I do not want to increase impervious surfaces in a floodplain. Bike lanes/shoulders are full of debris and really dont protect you, especially if a wider roadway results in higher speeds. I also do not want to mess with the 2-lane aesthetic. We need to prepare drivers for the road, not prepare the road for drivers. If you must widen it though, make the shoulders REAL bike lanes!! You have to tell drivers that cyclists belong there.
Roads and Highways Recommendations	US 276	again, this needs bike infrastructure more than it needs more/bigger car infrastructure
Roads and Highways Recommendations	US 276 in Pisgah Forest	Need to take care to limit sediment intrusion into the river both during construction and afterwards.
Roads and Highways Recommendations	US 276 in Pisgah Forest	Too many people are getting run over trying to enjoy the woods. That's not something that should happen.

of a 2-lane road nor do I think more impervious surfaces are good for water quality. Also, despite what you'll hear, the traffic is NOT that bad. The new roundabout should alleviate current backups, and a bike path would reduce vehicle trips into the frontcountry trailheads Roads and Highways US 64 - Brevard Recommendations No. Modernization impacts the local scenic beauty forever. That is why we live here. Roads and Highways US 64 - Brevard Recommendations 64 needs protected bikelanes! The speeds on the road make it terrifying to ride bikes on the road. Recommendations Carbon Beauty Section of road. Leave center turn lane for all adjacent roads or this improvement could cause more harm than good. Definitely support bicycle lanes and better safety for pedestrians along this section of road. Recommendations Roads and Highways US 64 - Brevard Recommendations Roads and Highways US			
Recommendations Forest and out of the forest. Roads and Highways US 276 in Pisgah Pecanimendations Forest Roads and Highways US 276 in Pisgah Recommendations Forest Roads and Highways US 276 in Pisgah Recommendations Forest Roads and Highways US 276 in Pisgah Recommendations Forest Roads and Highways US 276 in Pisgah Pecanimendations Forest Roads and Highways US 276 in Pisgah Recommendations Forest This Section of the road backs up all the time. More space for vehicles and bicycles to travel would be great! Roads and Highways US 276 in Pisgah Recommendations Forest This section of the road backs up all the time. More space for vehicles and bicycles to travel would be great! Roads and Highways US 276 in Pisgah Recommendations Forest Roads and Highways US 276 in Pisgah Recommendations Forest Roads and Highways US 276 in Pisgah Recommendations Forest Roads and Highways US 276 in Pisgah Recommendations Forest Roads and Highways US 276 in Pisgah Recommendations Forest Roads and Highways US 276 in Pisgah Recommendations Forest Roads and Highways US 276 in Pisgah Recommendations Forest Roads and Highways US 64 - Brevard Recommendations Roads and Highways US 64 - Brevard Recomme	•	· ·	This is a beautiful stretch of road through the forest. Maintenance only.
Recommendations Forest Roads and Highways US 276 in Pisgah Recommendations Forest US 277 in Pisgah Recommendations Forest US	,		
Recommendations Forest Roads and Highways US 276 in Pisgah Recommendations Forest This section of the road backs up all the time. More space for vehicles and bicycles to travel would be great! Recommendations Forest Roads and Highways US 276 in Pisgah Recommendations Forest Roads and Highways US 276 in Pisgah Recommendations Forest Roads and Highways US 276 in Pisgah Recommendations Forest Roads and Highways US 276 in Pisgah Recommendations Forest Roads and Highways US 276 in Pisgah Recommendations Forest Roads and Highways US 276 in Pisgah Recommendations Forest Roads and Highways US 276 in Pisgah Recommendations Forest I do not want to see 276 widened. I fully support a bike path like the Estatoe trail on the NE side of 276 from 64-Avery Ck. Bike lanes would be OK, but the speed is just too high for cars. I do not want to lose the aesthetic of a 2-lane road nor do I think more impervious surfaces are good for water quality. Also, despite what you'll hear, the traffic is NOT that both. The new roundabout should alleviate current backups, and a bike path would reduce vehicle trips into the frontcountry trailheads Roads and Highways US 64 - Brevard Recommendations Roads and Highways U	•	_	276 into Pisgah do you really need more I pan out how congested this gets?
Recommendations Forest do not support the demand right now. There needs to be safe access for bikes to the forest. Roads and Highways US 276 in Pisgah Recommendations Forest Roads and Highways US 275 in Pisgah Forest Roads and Highways US 276 in Pisgah I do not want to see 276 widened. I fully support a bike path like the Estatoe trail on the NE side of 276 from 64-Avery Ck. Bike lanes would be OK, but the speed is just too high for cars. I do not want to lose the aesthetic of a 2-lane road nor do I think more impervious surfaces are good for water quality. Also, despite what you'll hear, the traffic is NOT that bad. The new roundabout should alleviate current backups, and a bike path would reduce vehicle trips into the frontcountry trailheads Roads and Highways US 64 - Brevard Recommendations Roads and Hi			So glad bike lanes will be included!
Recommendations Forest Roads and Highways US 276 in Pisgah Recommendations Forest Roads and Highways US 276 in Pisgah Forest Ido not want to see 276 widened. If ully support a bike path like the Estatoe trail on the NE side of 276 from 64-Avery CK. Bike lanes would be OK, but the speed is just too high for cars. Ido not want to lose the aesthetic of a 2-lane road nor do I think more impervious surfaces are good for water quality. Also, despite what you'll hear, the traffic is NOT that bad. The new roundabout should alleviate current backups, and a bike path would reduce vehicle trips into the frontcountry trailheads Roads and Highways US 64 - Brevard Recommendations Roads and High			
Recommendations Roads and Highways See 276 in Pisgah Recommendations Roads and Highways Roads and Hig			This section of the road backs up all the time. More space for vehicles and bicycles to travel would be great!
Recommendations Forest 64-Avery Ck. Bike lanes would be OK, but the speed is just too high for cars. I do not want to lose the aesthetic of a 2-lane road nor do I think more impervious surfaces are good for water quality. Also, despite what you'll bear, the traffic is NOT that bad. The new roundabout should alleviate current backups, and a bike path would reduce vehicle trips into the frontcountry trailheads Roads and Highways US 64 - Brevard Recommendations Roads and Highways US 64 - Lake Recom			Cannot support this more for the cyclists, walkers and the drivers on the highway!! Safety for ALL!!
Recommendations Roads and Highways US 64 - Brevard Recommendations Roads and Highways US 64 - Lake Recommendations			64-Avery Ck. Bike lanes would be OK, but the speed is just too high for cars. I do not want to lose the aesthetic of a 2-lane road nor do I think more impervious surfaces are good for water quality. Also, despite what you'll hear, the traffic is NOT that bad. The new roundabout should alleviate current backups, and a bike path would
Recommendations Roads and Highways US 64 - Brevard Recommendations Roads and Highways US 64 - Lake Recommendations Not in support of this AT ALL. I saw what NCDOT did to "improve alignment and add climbing lanes" closer to lake toxaway. You didnt make 12' lanes some of them are like 20+ feet widewasting valuable resources and looking like crap. The corridor is super ugly, far too much pavement and concrete with denuded hill sides and abandoned asphalt in the woods. NCDOT ruined that section of 64 and I do not want NCDOT to ruin another one. Also, more lanes just make more traffic. Get people out of cars		US 64 - Brevard	This road is already "modern" compared to most other roads in the county. Focus on the worst first.
Recommendations Roads and Highways Roads and Highways Recommendations Roads and Highways Roads an		US 64 - Brevard	No. Modernization impacts the local scenic beauty forever. That is why we live here.
Recommendations Definitely support bicycle lanes and better safety for pedestrians along this section of road. Roads and Highways Roads and Hig		US 64 - Brevard	64 needs protected bikelanes! The speeds on the road make it terrifying to ride bikes on the road.
Recommendations Roads and Highways US 64 - Brevard Recommendations Roads and Highways US 64 - Lake Recommendations Roads and Highways US 64 - Rosman Not in support of this AT ALL. I saw what NCDOT did to "improve alignment and add climbing lanes" closer to lake toxaway. You didnt make 12' lanes some of them are like 20+ feet wide—wasting valuable resources and looking like cray. The corridor is super ugly, far too much pavement and concrete with denuded hill sides and abandoned asphalt in the woods. NCDOT ruined that section of 64 and I do not want NCDOT to ruin another one. Also, more lanes just make more traffic. Get people out of cars		US 64 - Brevard	
Recommendations Roads and Highways Recommendations Roads and Highways Roads and Highway		US 64 - Brevard	Fully support this only because of cycling improvements and aesthetic improvements of having an island.
Recommendations major increase in traffic calming measures for this area. people drive way too fast into town, folks can't hardly cross to access the grocery store. Roads and Highways US 64 - Brevard Recommendations Roads and Highways US 64 - Lake Recommendations Roads and Highways US 64 - Rosman Not sure. Need more info		US 64 - Brevard	With greenery - especially trees
Roads and Highways US 64 - Brevard Recommendations Roads and Highways US 64 - Lake Recommendations Toxaway Roads and Highways US 64 - Lake Recommendations Toxaway Roads and Highways US 64 - Lake Recommendations Toxaway Not in support of this AT ALL. I saw what NCDOT did to "improve alignment and add climbing lanes" closer to lake toxaway. You didnt make 12' lanes some of them are like 20+ feet widewasting valuable resources and looking like crap. The corridor is super ugly, far too much pavement and concrete with denuded hill sides and abandoned asphalt in the woods. NCDOT ruined that section of 64 and I do not want NCDOT to ruin another one. Also, more lanes just make more traffic. Get people out of cars		US 64 - Brevard	major increase in traffic calming measures for this area. people drive way too fast into town, folks can't hardly
Roads and Highways US 64 - Lake Recommendations Toxaway Not in support of this AT ALL. I saw what NCDOT did to "improve alignment and add climbing lanes" closer to lake toxaway. You didnt make 12' lanes some of them are like 20+ feet widewasting valuable resources and looking like crap. The corridor is super ugly, far too much pavement and concrete with denuded hill sides and abandoned asphalt in the woods. NCDOT ruined that section of 64 and I do not want NCDOT to ruin another one. Also, more lanes just make more traffic. Get people out of cars Roads and Highways US 64 - Rosman Not sure. Need more info		US 64 - Brevard	
Recommendations Toxaway lake toxaway. You didnt make 12' lanes some of them are like 20+ feet widewasting valuable resources and looking like crap. The corridor is super ugly, far too much pavement and concrete with denuded hill sides and abandoned asphalt in the woods. NCDOT ruined that section of 64 and I do not want NCDOT to ruin another one. Also, more lanes just make more traffic. Get people out of cars Roads and Highways US 64 - Rosman Not sure. Need more info			Modernization impacts the local scenic beauty forever.
	, ,		lake toxaway. You didnt make 12' lanes some of them are like 20+ feet widewasting valuable resources and looking like crap. The corridor is super ugly, far too much pavement and concrete with denuded hill sides and abandoned asphalt in the woods. NCDOT ruined that section of 64 and I do not want NCDOT to ruin
	•	US 64 - Rosman	Not sure. Need more info

Roads and Highways US 64 - Rosmar Recommendations	This project is along the Brevard Fault zone. Unlikely to have any movement along this suture zone between Paleozoic African & North American plates.
Roads and Highways US 64 - Rosmar Recommendations	Many people ride bicycles on this road, and it is currently unsafe to do so. Adding a multi use path would open up a safer option for bike commuters.
Roads and Highways US 64 - Rosmar Recommendations	Modernization impacts the local scenic beauty forever.
Roads and Highways US 64 - Rosmar Recommendations	Modernization impacts the local scenic beauty forever.
Roads and Highways US 64 - Rosmar Recommendations	n Please add bike lane!
Roads and Highways US 64 - Rosmar Recommendations	Please add bike lane!
Roads and Highways US 64 - Rosmar Recommendations	This area will be growing in the future and it is imperative that bicycle/pedestrian safety and access be accounted for EARLY on. A separate multi-use path is crucial as drivers go so fast on this road. It will also connect Brevard to Rosman for other means of travel. This would be a huge improvement!
Roads and Highways US 64 - Rosmar Recommendations	Yes!!! The volume of traffic on this section of US 64 is crazy busy. And, there are often pedestrians walking in the grass alongside the road which is dangerous. Hard to turn across traffic due to high speed through this section of road as well. Would improvements include a traffic light at the end of Cathey's Creek Church Road? It can be dangerous to turn onto Rosman Hwy due to volume/speed/limited sight distance.
Roads and Highways US 64 - Rosmar Recommendations	The project is not needed. I'm not opposed to it but it's a lot of money and I dont see a need. I am WAY more in favor of the multi-use path. Those are always needed!
Roads and Highways US 64 - Rosmar Recommendations	Not in favor of any more impervious surface area. Not enough traffic to be a problem. Definitely do not want to ruin nature or scenery for sightlines or straighter roads.
Roads and Highways US 64 - Rosmar Recommendations	With greenery - especially trees
Roads and Highways US 64 - Rosmar Recommendations	desperately needed. the number of non-car traffic thru here BEGS for traffic calming measures and alternative infrastructure, like multi use path. better crossing opportunities, as there are a number of businesses, including grocery store!
Roads and Highways US 64 - to Jacks Recommendations County Line	on Modernization impacts the local scenic beauty forever.
Roads and Highways US 64 - to Jacks Recommendations County Line	Not in support of this AT ALL. I saw what NCDOT did to "improve alignment and add climbing lanes" closer to lake toxaway. You didnt make 12' lanes some of them are like 20+ feet widewasting valuable resources and looking like crap. The corridor is super ugly, far too much pavement and concrete with denuded hill sides and abandoned asphalt in the woods. NCDOT ruined that section of 64 and I do not want NCDOT to ruin another one. Also, more lanes just make more traffic. Get people out of cars
Roads and Highways Wilson Rd Recommendations	Need to take care to limit sediment intrusion into the river both during construction and afterwards.
Roads and Highways Wilson Rd Recommendations	This road is a nightmare.
Roads and Highways Wilson Rd Recommendations	Wilson Rd. is a very dangerous road not only for bike traffic but also for motorized vehicles because of blind turns, narrow roads, and poor viability. This is a much needed improvement.
Roads and Highways Wilson Rd Recommendations	This road is very narrow and unsafe for cyclists or pedestrians. It is one of the main roads to get into Brevard if doing a bike ride though, so a shoulder bike lane is necessary. This would make travel safer for bikes and cars less likely to kill someone.

Roads and Highways Wilson Rd	I do not want to widen the road/lanes. I do not want to increase speeds on a primary cycling route. I do not
Recommendations	want to increase impervious surfaces in a floodplain. Bike lanes/shoulders are full of debris and really dont
	protect you, especially if a wider roadway results in higher speeds. I also do not want to mess with the 2-lane
	aesthetic. We need to prepare drivers for the road, not prepare the road for drivers. I fully support elevating
	the road out of the trouble spots for flooding.

Recommendations Transit New Park and Ride Clean up the existing lot on 64 Pright et 178. Seems that would be pienty Recommendations Transit New Park and Ride I support this as long as it does not add NEV parking spaces or imperious surfaces. There are several paved lot that Recommendations Transit New Park and Ride I support this as long as it does not add NEV parking spaces or imperious surfaces. There are several paved lot that Recommendations Transit New Park and Ride I support this as long as it does not add NEV parking spaces or imperious surfaces. There are several paved lot that Recommendations Transit New Park and Ride I support this as long as it does not add NEV parking spaces or imperious surfaces. There are several paved lot that Recommendations Transit New Park and Ride I support this as long as it does not add NEV parking spaces or imperious surfaces. There are several paved lot that Recommendations Transit New Park and Ride I support this as long as it does not add NEV parking spaces or imperious surfaces. There are several paved lot strate tecommendations Transit New Park and Ride I support this as long as it does not add NEV parking spaces or imperious surfaces. There are several paved lot strate tecommendations Transit New Park and Ride I support this as long as it does not add NEV parking spaces or imperious surfaces. There are several paved lot strate tecommendations Transit New Park and Ride I not congested as is. Need to be CUT of congested areas. New Park and Ride The old Bit to parking lot. Or Walmart or Belk's Recommendations Transit New Park and Ride Too congested as is. Need to be CUT of congested areas. New Park and Ride Too congested as is. Need to be CUT of congested areas. New Park and Ride Too congested as is. Need to be CUT of congested areas. New Park and Ride Too congested as is. Need to be CUT of congested areas. New Park and Ride Too congested as is. Need to be CUT of congested areas. New Park and Ride Too congested as is. Need to be CUT of congested areas. New Park a	Set	Item	Comment
Transit Existing Routes Final Identifications Francis Existing Routes Francis Francis Existing Routes Francis Francis Francis Existing Routes Francis Francis Existing Routes Francis Francis Francis Francis Existing Routes Francis Francis Existing Routes Francis Existing Routes Francis Existing Routes Francis Extended Comment Francis General Comment Francis General Comment Francis General Comment Francis Francis Existing Routes Francis	Transit	Existing Routes	The community needs to continue supporting such means for all workers to get to and from easily and inexpensively.
Recommendations Transit Easting Routes Provided the service in a route suggested into the forest. Endominations Fromit Ceneral Comment Ceneral Comment General Comment Genera	Recommendations		
Fransit Excommendations (Central Comment Excommendations) General Comment General Comment General Comment (Central Comment Excommendations) General Comment General Comment (Central Comment General Comment General Comment (Central Comment General Comment General Comment (Central Comment General Comment General Comment (Central Comment General Comment General Comment (Central Comment General Comment General Comment General Comment General Comment (Central Comment General Comment (Central Comment General Comment	Transit	Existing Routes	I'm all for multi-rider transport optionsbut do we have the volume to warrant full time use vs. on call/appt routing?
Recommendations framed	Recommendations		
Recommendations framed	Transit	Existing Routes	I'm fully in favor of more transit options, it would be nice if there was more alignment to recreation locationsI'm shocked
Fransk Execumentations General Comment This shocked there is no suggested route into the forest. At least taking people into the campground would be a buge improvement and allow people to get out of their crus. Peen better would be stops on demand all along the 276 corridor, with Stiding Book or Condition of the Commend of	Recommendations	· ·	
Recommendations General Comment This shocked there is no suggested route into the forest. At least taking people into the campground would be a huge improvement and allow people to get out of their cars. Even better would be stops on-demand all along the 276 corndor, with Siding Book of cracle of forestry being the ultimate turnaround. New Park and Ride Recommendations New Park and Ride Cerpooling, yes, Bilers, no, I're concerned about the bile terrific congestion New Park and Ride Usuapport this as long as it does not add SEV parking parces or impervious surfaces. There are several parved lots that would work the like the old bill-to. Also the potential for a growing-trass to off the Davidson River Connector just west of sk. O'rith parved ice areas the served from the new Except from the rease Except from the Except from the rease Except from the Reasement from the Reasement from the Reasement from the Reaseme		Existing Routes	
General Comment May Siding Rock or Cradie of Forestry being the ultimate tumaround. New Park and Ride General Code of Forestry being the ultimate tumaround. New Park and Ride General Code of Forestry being the ultimate tumaround. New Park and Ride General Rid			γ, το
General Comment This shocked there is no suggested route into the forest. At least taking people into the compround would be a huge improvement and allow people to get out of their cars. Even better would be stops on-demand all slong the 276 corridor, with Sliding focks or Crade of Postry being the butthrast tumaround. Recommendations		General Comment	TIM and/or other transit must extend to east and west shoulder communities
Transit Recommendations Transit New Park and Ride I done not to add to the traffic congestion Recommendations Transit New Park and Ride I done not to add to the traffic congestion Recommendations Transit New Park and Ride I done not to add to the traffic congestion Recommendations Transit New Park and Ride I done not to add to the traffic congestion Recommendations Transit New Park and Ride I support this as long as It does not add NRV parking spaces or impervious surfaces. There are several paved lots that would be plenty. Recommendations Transit Recommendations Reco			
with Siding Rock or Cradle of Forestry being the ultimate tumaround. New Park and Ride Recommendations New Park and Ride Park and Ride Recommendations New Regional Route Retain second under th	General Comment	General Comment	
Transit New Park and Ride Crapooling, yes. Bikers, no. I'm concerned about the bike traffic here. And it's growing. Recommendations Transit New Park and Ride Carpooling, yes. Bikers, no. I'm concerned about the bike traffic here. And it's growing. Recommendations Transit New Park and Ride Support this as long as it does not add NEW parking spaces or imprevious surfaces. There are several paved lots that would work fine like the old Bit-Lo. Also the potential for a grave/grass to off the paved lot shut work work office file like the old Bit-Lo. Also the potential for a grave/grass to off the paved lot shut work work office file like the old Bit-Lo. Also the potential for a grave/grass to off the paved lot shut work work office file like the old Bit-Lo. Also the potential for a grave/grass to off the paved lot shut work work office file like the old Bit-Lo. Also the potential for a grave/grass to off the paved lot shut work with business owners like the Walmart shopping center. I can't see the volume of cars exceeding the number of unused parking sports on a weekend. Transit New Park and Ride Recommendations New Park and Ride Ride Recommendations New Park and Rid			
Recommendations Transit Recomm	Trancit	Now Park and Ride	·
Transit Recommendations Transit Recommendations New Park and Ride Support this as long as it does not add REW parking space or impervious surfaces. There are several paved lots that would be plenty Recommendations Transit Recommendations New Park and Ride Support this as long as it does not add REW parking space or impervious surfaces. There are several paved lots that would work fine like the old Bit. A both the potential for a gravel/grass lot of the pursions River Connector just west of 64. Or the paved to across the street from the new Ecusta Brewery. I really dont see why CTP couldn't work with business owners like the Walmart shopping center. I can't see the volume of cars exceeding the number of unused parking sports on a weekend. Transit Recommendations Transit New Park and Ride		New Fark and Mide	in done not to add to the trame congestion
Recommendations Transit Recommendations Recommendation		Now Park and Pido	Clean up the existing let on 64 right at 178. Seems that would be plenty
Transit New Park and Ride Carpooling, yes. Bikers, no. I'm concerned about the bike traffic here. And it's growing. Recommendations New Park and Ride Support this as long as it does not add NEW parking spaces or impensious suffaces. There are several paved lost that work from like the Walmart shopping center. I can't see the volume of care exceeding the number of unused parking sports on a weekend. New Park and Ride The old Bi-Lo parking lot. Or Walmart or Belk's Recommendations Transit New Park and Ride The old Bi-Lo parking lot. Or Walmart or Belk's Recommendations Transit New Park and Ride Too congested as is. Need to be OUT of congested areas. Recommendations Transit New Park and Ride Too congested as is. Need to be OUT of congested areas. Recommendations Transit New Park and Ride Fix current park and ride lot at 64 and 178 Recommendations Transit New Park and Ride Fix current park and ride lot at 64 and 178 Recommendations Transit New Park and Ride Fix current park and ride lot at 64 and 178 Recommendations Transit New Park and Ride Fix current park and ride lot at 64 and 178 Recommendations Transit New Park and Ride Fix current park and ride lot at 64 and 178 Recommendations Transit New Park and Ride Fix current park and ride lot at 64 and 178 Recommendations Transit New Park and Ride Fix Current park and ride lot at 64 and 178 Recommendations Transit New Park and Ride Fix Current park and ride lot at 64 and 178 Recommendations Transit New Park and Ride Fix Current park and ride lot at 64 and 178 Recommendations Transit New Park and Ride Fix Current park and ride lot at 64 and 178 Recommendations Transit New Park and Ride Fix Current park and ride lot at 64 and 178 Recommendations Transit New Park and Ride Fix Current park and ride lot at 64 and 178 Recommendations Transit New Park and Ride Fix Current park and ride lot at 64 and 178 Recommendations Transit New Park and Ride Fix Current park and ride lot at 64 and 178 Recommendations Transit New Park and Ride Fix C		New Falk allu Niue	clean up the existing lot on 64 right at 176. Seems that would be plenty
Recommendations Transit Recommendations Recomm		Now Park and Dida	Cornecting was Dikars no I'm concerned about the bike traffic have And it's growing
Transit Recommendations New Park and Ride Fine June 1 and Bide A support this as long as it does not add NEW parking spaces or impervious surfaces. There are several paved lots that Recommendations New Park and Ride A support the support of the Institute of the June 1 and Institute of the June 2 and Institute of A.D. or the paved lot across the street from the new Ecusta Brewery. I really dont see why CTP couldnt work with business owners like the Walmart shopping center. I can't see the volume of cars exceeding the number of unused parking sports on a weekend. New Park and Ride The old Bi-Lo parking lot? New Park and Ride The old Bi-Lo parking lot? New Park and Ride Too congested as is. Need to be OUT of congested areas. Recommendations New Park and Ride A smore people commute to Asheville will need room to park vehicles Recommendations New Park and Ride Fix current park and ride lot at 64 and 178 Recommendation County Line Transit New Park and Ride Fix current park and ride lot at 64 and 178 Recommendations New Park and Ride Fix current park and ride lot at 64 and 178 Recommendations New Park and Ride Fix current park and ride lot at 64 and 178 Recommendations New Park and Ride Fix current park and ride lot at 64 and 178 Recommendations County Line Transit New Park and Ride Fix Current park and ride lot at 64 and 178 Recommendations County Line Transit New Park and Ride Fix Current park and ride lot at 64 and 178 Recommendations County Line Transit New Park and Ride Fix Current park and ride lot at 64 and 178 Recommendations County Line Transit New Park and Ride Fix Current park and ride lot at 64 and 178 Recommendations County Line Transit New Park and Ride Fix Current park and ride lot at 64 and 178 Recommendations New Park and Ride Fix Current park and ride lot at 64 and 178 Recommendations County Line Transit New Park and Ride Fix Current park and ride lot at 64 and 178 Recommendations New Park and Ride Fix Current park and ride lot at 64 and 178 Recommendat		New Park and Ride	Carpooling, yes. Bikers, no. 1 m concerned about the bike traffic here. And it's growing.
Recommendations Recommendation		New Paul - 1911	Lauran ant this as language and all NICNA and the same of the same
64. Or the pawed lot across the street from the new Ecusta Brewery, I really dont see why CTP couldnt work with business owners like the Walmart shopping center. I can't see the volume of cars exceeding the number of unused parking sports on a weekend.		New Park and Ride	
owners like the Walmart shopping center. I can't see the volume of cars exceeding the number of unused parking sports on a weekend. Transit New Park and Ride The old Bi-Lo parking lot. Or Walmart or Belk's Recommendations Transit New Park and Ride The old Bi-Lo parking lot. Or Walmart or Belk's Recommendations Transit New Park and Ride To congested as is. Need to be OUT of congested areas. Recommendations Transit New Park and Ride To congested as is. Need to be OUT of congested areas. Recommendations County Line Transit New Park and Ride Transit New Regional Route Fathom the increase in traffic? We need to have all means of moving people efficiently and effectively. Transit New Regional Route Festim the increase in traffic? We need to have all means of moving people efficiently and effectively. Transit New Regional Route Festim the increase in traffic? We need to have all means of moving people efficiently and effectively. Transit New Regional Route Festim the increase in traffic? We need to have all means of moving people efficiently and effectively. Transit New Regional Route Festim the increase in traffic? We need to have all means of moving people efficiently and effectively. Transit New Regional Route Festim the region in our testing the region of the region of the region of the regi	Recommendations		
Transit New Park and Ride The old Bi-Lo parking lot. Or Walmart or Belk's Recommendations Transit New Park and Ride The old Bi-Lo parking lot? Recommendations Transit New Park and Ride To congested as is. Need to be OUT of congested areas. Recommendations Transit New Park and Ride - As more people commute to Asheville will need room to park vehicles Recommendations Transit New Park and Ride - For carpooling, yes. For bikers, no. County Line Transit New Park and Ride - For carpooling, yes. For bikers, no. County Line Transit New Park and Ride - For carpooling, yes. For bikers, no. County Line Transit New Park and Ride - Walmart, New Park and Ride - Walmart, New Park and Ride - For carpooling yes. For bikers, no. County Line Transit New Park and Ride - Walmart, New Park and Ride - Walmart, New Park and Ride - Walmart, New Park and Ride - Walmart of this fit does not create a new parking lot. If you can use an area that is already pawed or gravel, County Line Transit New Park and Ride - Turkey Pen entrance and or Pisgah Coffee Recommendations County Line Transit New Park and Ride - Turkey Pen entrance and or Pisgah Coffee Recommendations New Park and Ride - Turkey Pen entrance and or Pisgah Coffee Recommendations New Park and Ride - Turkey Pen entrance and or Pisgah Coffee Recommendations New Regional Route Public transportation to the airport and Asheville!!! Especially as we are seeing more and more tourism, it would New Regional Route Public transportation to the airport and Asheville!!! Especially as we are seeing more and more tourism, it would New Regional Route Public transportation to the airport and Asheville!!! Especially as we are seeing more and more tourism, it would New Regional Route Public transportation to the airport and Asheville!!! Especially as we are seeing more and more tourism, it would New Regional Route Public transportation to the airport and Asheville!! Especially as to not safe to bike. This also helps serve those in our community that do not have the means to drive or own a car. This			
Transit New Park and Ride The old Bi-Lo parking lot. Or Walmart or Belk's Recommendations Fransit New Park and Ride The old Bi-Lo parking lot? Recommendations Transit New Park and Ride Too congested as is. Need to be OUT of congested areas. Recommendations Transit New Park and Ride - As more people commute to Asheville will need room to park vehicles County Line Transit New Park and Ride - Fix current park and ride lot at 64 and 178 Recommendations County Line Transit New Park and Ride - For carpooling, yes. For bikers, no. County Line County Line Transit New Park and Ride - No details on location but by name assume location is near Turkey Pen on the Transylvania/Henderson Co line on NC 280 Recommendations County Line Transit New Park and Ride - Would be in support of this if it does not create a new parking lot. If you can use an area that is already paved or gravel, furnish Transit New Park and Ride - I would be in support. There are several options. Transit New Park and Ride - Urkey Pen end to have all means of moving people efficiently and effectively. Transit New Park and Ride - Urkey Pen end to have all means of moving people efficiently and effectively. Transit New Park and Ride - Vickey Pen entrance and or Pisgah Coffee Recommendations Transit New Regional Route Fathom the increase in traffic? We need to have all means of moving people efficiently and effectively. Transit New Regional Route Public transportation to the airport and Asheville! Especially as we are seeing more and more tourism, it would also support locals getting to the airport, and Asheville. Transit New Regional Route VES!!!! Please provide transit to the airport and Asheville!! Especially as we are seeing more and more tourism, it would also support locals getting to the airport, and Asheville. There is no way to get the airport and perhaps some other key spots along the way like Mills River Ingles, Sierra Newada/Riveter, Biltmore Park, etc. Make sure to consider large capacity bike racks on the busses: These ca			owners like the Walmart shopping center. I can't see the volume of cars exceeding the number of unused parking sports
Recommendations Transit New Park and Ride The old BI-Lo parking lot? Recommendations Transit New Park and Ride Too congested as is. Need to be OUT of congested areas. Recommendations Transit New Park and Ride - As more people commute to Asheville will need room to park vehicles Recommendations County Line Transit New Park and Ride - Fix current park and ride lot at 64 and 178 Recommendations County Line Transit New Park and Ride - For carpooling, yes. For bikers, no. County Line Transit New Park and Ride - No details on location but by name assume location is near Turkey Pen on the Transylvania/Henderson Co line on NC 280 Recommendations County Line Transit New Park and Ride - VESI Give people options to carpool and clear up our roads. Recommendations County Line Transit New Park and Ride - I would be in support of this if it does not create a new parking lot. If you can use an area that is already paved or gravel, Recommendations County Line Transit New Park and Ride - Turkey Pen entrance and or Pisgah Coffee Recommendations County Line Transit New Park and Ride - Turkey Pen entrance and or Pisgah Coffee Recommendations County Line Transit New Regional Route Fathom the increase in traffic? We need to have all means of moving people efficiently and effectively. Recommendations Transit New Regional Route Public transportation to the airport would greatly benefit our community Recommendations Transit New Regional Route Public transportation to the airport and Asheville!! Especially as we are seeing more and more tourism, it would Recommendations Transit New Regional Route YESY EYSIII! Please provide transit to the airport. It would also support locals getting to the airport, and Asheville. Transit New Regional Route YESY YESIII!! We sooooon need a public transit option to get to Asheville and vice/versa to cut down on traffic. It needs to Asheville New Regional Route YESY YESIII!! We sooooon need a public transit option to get to Asheville and vice/versa to cut down on traffic. It needs to Asheville New Regional			on a weekend.
Transit New Park and Ride Too congested as is. Need to be OUT of congested areas. Recommendations Transit New Park and Ride Too congested as is. Need to be OUT of congested areas. Recommendations Transit New Park and Ride As more people commute to Asheville will need room to park vehicles Recommendations County Line Transit New Park and Ride - Fix current park and ride lot at 64 and 178 Recommendations County Line Transit New Park and Ride - For carpooling, yes. For bikers, no. Recommendations County Line Transit New Park and Ride - No details on location but by name assume location is near Turkey Pen on the Transylvania/Henderson Co line on NC 280 Recommendations County Line Transit New Park and Ride - I would be in support of this if it does not create a new parking lot. If you can use an area that is already paved or gravel, for the fully in support. There are several options. Transit New Park and Ride - I would be in support of this if it does not create a new parking lot. If you can use an area that is already paved or gravel, for the fully in support. There are several options. Transit New Regional Route Fathom the increase in traffic? We need to have all means of moving people efficiently and effectively. Transit New Regional Route Fathom the increase in traffic? We need to have all means of moving people efficiently and effectively. Transit New Regional Route Public transportation to the airport would greatly benefit our community Recommendations Transit New Regional Route Public transportation to the airport and Asheville! Especially as we are seeing more and more tourism, it would associated and the proving people efficiently as the airport, and Asheville be great to have public transit to the airport and Asheville as 280 is not safe to bike. This also helps serve those in our community that do not have the means to drive or own a car. This is so needed!!! Transit New Regional Route YESYESYESYES!!!! Please provide transit to the airport and sheville as 280 is not safe to bike. T	Transit	New Park and Ride	The old Bi-Lo parking lot. Or Walmart or Belk's
Recommendations Transit New Park and Ride Too congested as is. Need to be OUT of congested areas. Recommendations Transit New Park and Ride - As more people commute to Asheville will need room to park vehicles Recommendations County Line Transit New Park and Ride - Fix current park and ride lot at 64 and 178 Recommendations County Line Transit New Park and Ride - For carpooling, yes. For bikers, no. County Line Transit New Park and Ride - No details on location but by name assume location is near Turkey Pen on the Transylvania/Henderson Co line on NC 280 Recommendations County Line Transit New Park and Ride - VESI Give people options to carpool and clear up our roads. Recommendations County Line Transit New Park and Ride - I would be in support of this if it does not create a new parking lot. If you can use an area that is already paved or gravel, Recommendations County Line Transit New Park and Ride - Turkey Pen entrance and or Pisgah Coffee Recommendations County Line Transit New Park and Ride - Turkey Pen entrance and or Pisgah Coffee Recommendations County Line Transit New Regional Route Fathom the increase in traffic? We need to have all means of moving people efficiently and effectively. To Asheville New Regional Route Fathom the increase in traffic? We need to have all means of moving people efficiently and effectively. Transit New Regional Route Fathom the increase in traffic? We need to have all means of moving people efficiently and effectively. Transit New Regional Route Fathom the increase in traffic? We need to have all means of moving people efficiently and effectively. Transit New Regional Route Fathom the increase in traffic? We need to have all means of moving people efficiently and effectively. Transit New Regional Route Fathom the increase in traffic? We need to have all means of moving people efficiently and effectively. Transit New Regional Route Fathom the increase in traffic? We need to have all means of moving people efficiently and effectively. To Asheville Transit New Regional Route F	Recommendations		
Recommendations Transit Recommendations Recommendations Recommendations Transit Recommendations Transi	Transit	New Park and Ride	The old Bi-Lo parking lot?
Transit New Park and Ride - As more people commute to Asheville will need room to park vehicles Recommendations County Line Transit New Park and Ride - Fix current park and ride lot at 64 and 178 Recommendations County Line Transit New Park and Ride - Fix current park and ride lot at 64 and 178 Recommendations County Line Transit New Park and Ride - For carpooling, yes. For bikers, no. Recommendations County Line Transit New Park and Ride - No details on location but by name assume location is near Turkey Pen on the Transylvania/Henderson Co line on NC 280 Recommendations County Line Transit New Park and Ride - YES! Give people options to carpool and clear up our roads. Recommendations County Line Transit New Park and Ride - Would be in support of this if it does not create a new parking lot. If you can use an area that is already paved or gravel, recommendations Transit New Park and Ride - Turkey Pen entrance and or Pisgah Coffee Recommendations Transit New Regional Route Fathom the increase in traffic? We need to have all means of moving people efficiently and effectively. Recommendations Transit New Regional Route Public transportation to the airport and Asheville!!! Especially as we are seeing more and more tourism, it would recommendations Transit New Regional Route YES!!!! Please provide transit to the airport and Asheville!!! Especially as we are seeing more and more tourism, it would be great to have public transit to the airport and Asheville!!! Especially as we are seeing more and more tourism, it would be great to have public transit to the airport and Asheville!!! Especially as we are seeing more and more tourism, it would to Asheville Transit New Regional Route YES!!!! Please provide transit to the airport and Asheville!!! Especially as we are seeing more and more tourism, it would be great to have public transit to the airport and Asheville!! Is pecially as we are seeing more and more tourism, it would also support locals getting to the airport, and Asheville to Asheville Transit New Regional Ro	Recommendations		
Transit New Park and Ride - As more people commute to Asheville will need room to park vehicles Recommendations Transit New Park and Ride - Fix current park and ride lot at 64 and 178 Recommendations Transit New Park and Ride - For carpooling, yes, For bikers, no. County Line Transit New Park and Ride - No details on location but by name assume location is near Turkey Pen on the Transylvania/Henderson Co line on NC 280 Recommendations Transit New Park and Ride - VESI Give people options to carpool and clear up our roads. Recommendations County Line Transit New Park and Ride - I would be in support of this if it does not create a new parking lot. If you can use an area that is already paved or gravel, fully in support. There are several options. Transit New Park and Ride - Turkey Pen entrance and or Pisgah Coffee Recommendations New Park and Ride - Turkey Pen entrance and or Pisgah Coffee County Line Transit New Park and Ride - Turkey Pen entrance and or Pisgah Coffee Recommendations New Regional Route Fathom the increase in traffic? We need to have all means of moving people efficiently and effectively. Recommendations New Regional Route Public transportation to the airport would greatly benefit our community to Asheville Transit New Regional Route YES!!!! Please provide transit to the airport and Asheville!!! Especially as we are seeing more and more tourism, it would to Asheville New Regional Route YES!!!! Please provide transit to the airport and Asheville!! Especially as we are seeing more and more tourism, it would to Asheville New Regional Route YES YES YES!!!! We soooooo need a public transit option to get to Asheville and vice/versa to cut down on traffic. It needs to Asheville New Regional Route YES YES YES!!!! We soooooo need a public transit option to get to Asheville and vice/versa to cut down on traffic. It needs to stop at the airport and perhaps some other key spots along the way like Mills River Ingles, Sierra Nevada/Riveter, Biltmore Park, etc. Make sure to consider large capacity blike racko	Transit	New Park and Ride	Too congested as is. Need to be OUT of congested areas.
Recommendations County Line Transit New Park and Ride - Fix current park and ride lot at 64 and 178 Recommendations County Line Transit New Park and Ride - For carpooling, yes. For bikers, no. Recommendations County Line Transit New Park and Ride - No details on location but by name assume location is near Turkey Pen on the Transylvania/Henderson Co line on NC 280 Recommendations County Line Transit New Park and Ride - YESI Give people options to carpool and clear up our roads. Recommendations County Line Transit New Park and Ride - I would be in support of this if it does not create a new parking lot. If you can use an area that is already paved or gravel, Recommendations County Line Transit New Park and Ride - Turkey Pen entrance and or Pisgah Coffee Recommendations County Line Transit New Regional Route Fathorn the increase in traffic? We need to have all means of moving people efficiently and effectively. Recommendations Transit New Regional Route Public transportation to the airport would greatly benefit our community to Asheville Transit New Regional Route Public transportation to the airport and Asheville!!! Especially as we are seeing more and more tourism, it would Recommendations New Regional Route YES!!!! Please provide transit to the airport and Asheville! It would also support locals getting to the airport, and Asheville be great to have public transit to the airport and Asheville as 280 is not safe to bike. This also helps serve those in our community that do not have the means to drive or own a car. This is so needed!!! Transit New Regional Route YES YES YES!!!! We soooooo need a public transit option to get to Asheville and vice/versa to cut down on traffic. It needs to stop at the airport and perhaps some other key spots along the way like Mills Mills River ingles, Sierra Nevada/Riveter, Billmore Park, etc. Make sure to consider large capacity bythe racks on the busses: These can be done for up to 7 bikes in a northshore style rack for a hitch, or in Lenzerheide Switzerland they have them per	Recommendations		
Recommendations County Line Transit New Park and Ride - Fix current park and ride lot at 64 and 178 Recommendations County Line Transit New Park and Ride - For carpooling, yes. For bikers, no. Recommendations County Line Transit New Park and Ride - No details on location but by name assume location is near Turkey Pen on the Transylvania/Henderson Co line on NC 280 Recommendations County Line Transit New Park and Ride - YESI Give people options to carpool and clear up our roads. Recommendations County Line Transit New Park and Ride - I would be in support of this if it does not create a new parking lot. If you can use an area that is already paved or gravel, Recommendations County Line Transit New Park and Ride - Turkey Pen entrance and or Pisgah Coffee Recommendations County Line Transit New Regional Route Fathorn the increase in traffic? We need to have all means of moving people efficiently and effectively. Recommendations Transit New Regional Route Public transportation to the airport would greatly benefit our community to Asheville Transit New Regional Route Public transportation to the airport and Asheville!!! Especially as we are seeing more and more tourism, it would Recommendations New Regional Route YES!!!! Please provide transit to the airport and Asheville! It would also support locals getting to the airport, and Asheville be great to have public transit to the airport and Asheville as 280 is not safe to bike. This also helps serve those in our community that do not have the means to drive or own a car. This is so needed!!! Transit New Regional Route YES YES YES!!!! We soooooo need a public transit option to get to Asheville and vice/versa to cut down on traffic. It needs to stop at the airport and perhaps some other key spots along the way like Mills Mills River ingles, Sierra Nevada/Riveter, Billmore Park, etc. Make sure to consider large capacity bythe racks on the busses: These can be done for up to 7 bikes in a northshore style rack for a hitch, or in Lenzerheide Switzerland they have them per	Transit	New Park and Ride -	As more people commute to Asheville will need room to park vehicles
Recommendations County Line Recommendations County Line Recommendations Recomm	Recommendations	County Line	
Recommendations County Line Transit New Park and Ride - For carpooling, yes. For bikers, no. Recommendations County Line Transit New Park and Ride - No details on location but by name assume location is near Turkey Pen on the Transylvania/Henderson Co line on NC 280 Recommendations County Line Transit New Park and Ride - YESI Give people options to carpool and clear up our roads. Recommendations County Line Transit New Park and Ride - I would be in support of this if it does not create a new parking lot. If you can use an area that is already paved or gravel, fully in support. There are several options. New Park and Ride - Turkey Pen entrance and or Pisgah Coffee Recommendations County Line Transit New Regional Route Recommendations New Regional Route Fathom the increase in traffic? We need to have all means of moving people efficiently and effectively. Recommendations to Asheville New Regional Route YESIII! Please provide transit to the airport and Asheville!!! Especially as we are seeing more and more tourism, it would recommendations Recommendations New Regional Route YESIII! Please provide transit to the airport. It would also support locals getting to the airport, and Asheville. There is no way to get there right now besides driving a personal vehicle as 280 is not safe to bike. This also helps serve those in our community that do not have the means to drive or own a car. This is so needed!!! Transit New Regional Route YES YES YES YES!!!! We soooooo need a public transit option to get to Asheville and vice/versa to cut down on traffic. It needs to Asheville to Asheville Shering Agents and preference an	Transit	<u>'</u>	Fix current park and ride lot at 64 and 178
Transit Recommendations County Line Transit New Park and Ride - For carpooling, yes. For bikers, no. Recommendations County Line Transit New Park and Ride - Vest Give people options to carpool and clear up our roads. Recommendations County Line Transit New Park and Ride - Would be in support of this if it does not create a new parking lot. If you can use an area that is already paved or gravel, fully in support. There are several options. County Line Transit New Park and Ride - Turkey Pen entrance and or Pisgah Coffee Recommendations County Line Transit New Regional Route Fathorn the increase in traffic? We need to have all means of moving people efficiently and effectively. To Asheville Transit New Regional Route Public transportation to the airport would greatly benefit our community To Asheville Transit New Regional Route YES!!!! Please provide transit to the airport and Asheville!!! Especially as we are seeing more and more tourism, it would be great to have public transit to the airport. It would also support locals getting to the airport, and Asheville. There is no way to get there right now besides driving a personal vehicle as 280 is not safe to bike. This also helps serve those in our community that do not have the means to drive or own a car. This is so needed!!! New Regional Route YESYESYES!!!! We sooooon need a public transit option to get to Asheville and vice/versa to cut down on traffic. It needs to Asheville New Regional Route YESYESYES!!!! We sooooon need a public transit option to get to Asheville and vice/versa to cut down on traffic. It needs to Asheville New Regional Route YESYESYES!!!! We sooooon need a public transit option to get to Asheville and vice/versa to cut down on traffic. It needs to Asheville New Regional Route Walmart, Belk or old Bi Lo parking lots. New Regional Route Walmart, Belk or old Bi Lo parking lots. New Regional Route Retain some of uniqueness!!	Recommendations		
Recommendations County Line Transit New Park and Ride - No details on location but by name assume location is near Turkey Pen on the Transylvania/Henderson Co line on NC 280 Recommendations Transit New Park and Ride - YES! Give people options to carpool and clear up our roads. Recommendations County Line Transit New Park and Ride - I would be in support of this if it does not create a new parking lot. If you can use an area that is already paved or gravel, fully in support. There are several options. Transit New Park and Ride - Turkey Pen entrance and or Pisgah Coffee Recommendations County Line Transit New Regional Route Fathom the increase in traffic? We need to have all means of moving people efficiently and effectively. to Asheville Transit New Regional Route YES!!!! Please provide transit to the airport and Asheville!!! Especially as we are seeing more and more tourism, it would not askey to get there right now besides driving a personal vehicle as 280 is not safe to bike. This also helps serve those in our community that do not have the means to drive or own a car. This is so needed!!! Transit New Regional Route YES YES YES!!!! We sooooon need a public transit option to get to Asheville and vice/versa to cut down on traffic. It needs to Asheville to Asheville New Regional Route YES YES YES YES!!!! We sooooon need a public transit option to get to Asheville and vice/versa to cut down on traffic. It needs to Asheville New Regional Route YES	Transit	· · · · · · · · · · · · · · · · · · ·	For carpooling, ves. For bikers, no.
Transit Recommendations Transit New Park and Ride - No details on location but by name assume location is near Turkey Pen on the Transylvania/Henderson Co line on NC 280 County Line Transit New Park and Ride - YESI Give people options to carpool and clear up our roads. County Line Transit New Park and Ride - I would be in support of this if it does not create a new parking lot. If you can use an area that is already paved or gravel, Recommendations County Line Transit New Park and Ride - Turkey Pen entrance and or Pisgah Coffee Recommendations County Line Transit New Regional Route Fathom the increase in traffic? We need to have all means of moving people efficiently and effectively. To Asheville Transit New Regional Route Public transportation to the airport would greatly benefit our community to Asheville Transit New Regional Route Public transportation to the airport and Asheville!!! Especially as we are seeing more and more tourism, it would be great to have public transit to the airport. It would also support locals getting to the airport, and Asheville. There is no way to get there right now besides driving a personal vehicle as 280 is not safe to bike. This also helps serve those in our community that do not have the means to drive or own a car. This is so needed!!! New Regional Route YES YES YES YES It!!! We soooooo need a public transit option to get to Asheville and vice/versa to cut down on traffic. It needs to Asheville New Regional Route YES YES YES It!!! We soooooo need a public transit option to get to Asheville and vice/versa to cut down on traffic. It needs to Asheville New Regional Route YES YES YES It!!! We soooooo need a public transit option to get to Asheville and vice/versa to cut down on traffic. It needs to Asheville New Regional Route YES			
Transit New Park and Ride - YESI Give people options to carpool and clear up our roads. Recommendations County Line Transit New Park and Ride - I would be in support of this if it does not create a new parking lot. If you can use an area that is already paved or gravel, fully in support. There are several options. Transit New Park and Ride - Turkey Pen entrance and or Pisgah Coffee Recommendations County Line fully in support. There are several options. Transit New Regional Route Fathom the increase in traffic? We need to have all means of moving people efficiently and effectively. Recommendations to Asheville Transit New Regional Route Public transportation to the airport would greatly benefit our community to Asheville Transit New Regional Route Public transportation to the airport and Asheville!!! Especially as we are seeing more and more tourism, it would be great to have public transit to the airport. It would also support locals getting to the airport, and Asheville. There is no way to get there right now besides driving a personal vehicle as 280 is not safe to bike. This also helps serve those in our community that do not have the means to drive or own a car. This is so needed!!! Transit New Regional Route YES YES YES!!!! We sooooon need a public transit option to get to Asheville and vice/versa to cut down on traffic. It needs to Asheville To Asheville New Regional Route YES YES YES YES!!!! We sooooon need a public transit option to get to Asheville Route Ingles, Sierra Nevada/Riveter, Biltmore Park, etc. Make sure to consider large capacity bike racks on the busses: These can be done for up to 7 bikes in a northshore style rack for a hitch, or in Lenzerheide Switzerland they have them permanently mounted to the back of the bus. Transit New Regional Route Retain some of uniqueness!!		· · · · · · · · · · · · · · · · · · ·	No details on location but by name assume location is near Turkey Pen on the Transylvania/Henderson Co line on NC 280
New Park and Ride - YES! Give people options to carpool and clear up our roads. County Line			
Transit New Regional Route Public transportation to the airport and Asheville! New Regional Route Public transportation to the airport and Asheville! New Regional Route Public transportation to the airport and Asheville! New Regional Route Feat to have privide transit to the airport. It would also support locals getting to the airport, and Asheville. Transit New Regional Route Public transportation to the airport and Asheville! Transit New Regional Route Public transportation to the airport and Asheville! New Regional Route Public transportation to the airport and Asheville! Transit New Regional Route Public transportation to the airport and Asheville! New Regional Route Public transportation to the airport and Asheville! Transit New Regional Route Public transportation to the airport and Asheville! Degreat to have public transit to the airport. It would also support locals getting to the airport, and Asheville. There is no way to get there right now besides driving a personal vehicle as 280 is not safe to bike. This also helps serve those in our community that do not have the means to drive or own a car. This is so needed!!! Transit New Regional Route YESYES YESYES!!!! We soooooo need a public transit option to get to Asheville and vice/versa to cut down on traffic. It needs to stop at the airport and perhaps some other key spots along the way like Mills River Ingles, Sierra Nevada/Riveter, Biltmore Park, etc. Make sure to consider large capacity bike racks on the busses: These can be done for up to 7 bikes in a northshore style rack for a hitch, or in Lenzerheide Switzerland they have them permanently mounted to the back of the bus. Transit New Regional Route Walmart, Belk or old Bi Lo parking lots. Transit New Regional Route Retain some of uniqueness!!		·	VESI Give people ontions to carpool and clear up our roads
Transit New Park and Ride - I would be in support of this if it does not create a new parking lot. If you can use an area that is already paved or gravel, fully in support. There are several options. Transit New Park and Ride - Turkey Pen entrance and or Pisgah Coffee Recommendations County Line Transit New Regional Route Fathom the increase in traffic? We need to have all means of moving people efficiently and effectively. To Asheville Transit New Regional Route Public transportation to the airport would greatly benefit our community to Asheville Transit New Regional Route YES!!!! Please provide transit to the airport and Asheville!!! Especially as we are seeing more and more tourism, it would to Asheville be great to have public transit to the airport. It would also support locals getting to the airport, and Asheville. There is no way to get there right now besides driving a personal vehicle as 280 is not safe to bike. This also helps serve those in our community that do not have the means to drive or own a car. This is so needed!!! Transit New Regional Route YES YES YES!!!! We soooooo need a public transit option to get to Asheville and vice/versa to cut down on traffic. It needs to Asheville New Regional Route YES YES YES!!!! We soooooo need a public transit option to get to Asheville And vice/versa to cut down on traffic. It needs to Asheville New Regional Route Walmart, Belk or old Bi Lo parking lots. New Regional Route Walmart, Belk or old Bi Lo parking lots. New Regional Route Retain some of uniqueness!!			TES, GIVE PEOPLE OPTIONS to carpool and clear up our rouds.
Transit New Regional Route YES!!!! Please provide transit to the airport and Asheville!!! Especially as we are seeing more and more tourism, it would be great to have public transit to has eit on the airport. It would also support locals getting to the airport, and Asheville. Transit New Regional Route YES!!!! Please provide transit to the airport and Asheville!!! Especially as we are seeing more and more tourism, it would be great to have public transit to he airport. It would also support locals getting to the airport, and Asheville. There is no way to get there right now besides driving a personal vehicle as 280 is not safe to bike. This also helps serve those in our community that do not have the means to drive or own a car. This is so needed!!! Transit New Regional Route YES YES YES YES!!!! We soooooo need a public transit option to get to Asheville and vice/versa to cut down on traffic. It needs to Asheville Sheville Asheville as 280 is not safe to bike. This also helps serve those in our community that do not have the means to drive or own a car. This is so needed!!! Transit New Regional Route YES YES YES!!!! We soooooo need a public transit option to get to Asheville and vice/versa to cut down on traffic. It needs to Asheville Biltmore Park, etc. Make sure to consider large capacity bike racks on the busses: These can be done for up to 7 bikes in a northshore style rack for a hitch, or in Lenzerheide Switzerland they have them permanently mounted to the back of the bus. Transit New Regional Route Retain some of uniqueness!!		· · · · · · · · · · · · · · · · · · ·	I would be in support of this if it does not create a new parking lot. If you can use an area that is already payed or grayel
Transit New Park and Ride - Turkey Pen entrance and or Pisgah Coffee County Line New Regional Route Fathom the increase in traffic? We need to have all means of moving people efficiently and effectively. to Asheville Transit New Regional Route Public transportation to the airport would greatly benefit our community to Asheville Transit New Regional Route YES!!!! Please provide transit to the airport and Asheville!!! Especially as we are seeing more and more tourism, it would to Asheville be great to have public transit to the airport. It would also support locals getting to the airport, and Asheville. There is no way to get there right now besides driving a personal vehicle as 280 is not safe to bike. This also helps serve those in our community that do not have the means to drive or own a car. This is so needed!!! Transit New Regional Route YES YES YES!!!! We soooooo need a public transit option to get to Asheville and vice/versa to cut down on traffic. It needs to Asheville to Asheville to stop at the airport and perhaps some other key spots along the way like Mills River Ingles, Sierra Nevada/Riveter, Biltmore Park, etc. Make sure to consider large capacity bike racks on the busses: These can be done for up to 7 bikes in a northshore style rack for a hitch, or in Lenzerheide Switzerland they have them permanently mounted to the back of the bus. Transit New Regional Route Walmart, Belk or old Bi Lo parking lots. Recommendations to Asheville Transit New Regional Route Retain some of uniqueness!!			
Transit New Regional Route Public transportation to the airport would greatly benefit our community to Asheville Transit New Regional Route Public transportation to the airport would greatly benefit our community to Asheville Transit New Regional Route Public transportation to the airport and Asheville!!! Especially as we are seeing more and more tourism, it would be great to have public transit to the airport. It would also support locals getting to the airport, and Asheville. There is no way to get there right now besides driving a personal vehicle as 280 is not safe to bike. This also helps serve those in our community that do not have the means to drive or own a car. This is so needed!!! Transit New Regional Route YES YES YES!!!! We soooooo need a public transit option to get to Asheville and vice/versa to cut down on traffic. It needs to Asheville to Asheville to stop at the airport and perhaps some other key spots along the way like Mills River Ingles, Sierra Nevada/Riveter, Biltmore Park, etc. Make sure to consider large capacity bike racks on the busses: These can be done for up to 7 bikes in a northshore style rack for a hitch, or in Lenzerheide Switzerland they have them permanently mounted to the back of the bus. Transit New Regional Route Walmart, Belk or old Bi Lo parking lots. Transit New Regional Route Retain some of uniqueness!!			
Transit New Regional Route Fathom the increase in traffic? We need to have all means of moving people efficiently and effectively. to Asheville Transit New Regional Route Public transportation to the airport would greatly benefit our community to Asheville Transit New Regional Route YESIIII Please provide transit to the airport and Asheville!!! Especially as we are seeing more and more tourism, it would to Asheville be great to have public transit to the airport. It would also support locals getting to the airport, and Asheville. There is no way to get there right now besides driving a personal vehicle as 280 is not safe to bike. This also helps serve those in our community that do not have the means to drive or own a car. This is so needed!!! Transit New Regional Route YES YES YES!!!! We soooooo need a public transit option to get to Asheville and vice/versa to cut down on traffic. It needs to Asheville to Asheville to stop at the airport and perhaps some other key spots along the way like Mills River Ingles, Sierra Nevada/Riveter, Biltmore Park, etc. Make sure to consider large capacity bike racks on the busses: These can be done for up to 7 bikes in a northshore style rack for a hitch, or in Lenzerheide Switzerland they have them permanently mounted to the back of the bus. Transit New Regional Route Walmart, Belk or old Bi Lo parking lots. Recommendations New Regional Route Retain some of uniqueness!!			Turkey Pell entrance and or Pisgan Conee
Transit New Regional Route Public transportation to the airport would greatly benefit our community to Asheville Transit New Regional Route YES!!!! Please provide transit to the airport and Asheville!!! Especially as we are seeing more and more tourism, it would to Asheville be great to have public transit to the airport. It would also support locals getting to the airport, and Asheville. There is no way to get there right now besides driving a personal vehicle as 280 is not safe to bike. This also helps serve those in our community that do not have the means to drive or own a car. This is so needed!!! Transit New Regional Route YES YES YES!!!! We soooooo need a public transit option to get to Asheville and vice/versa to cut down on traffic. It needs to Asheville to stop at the airport and perhaps some other key spots along the way like Mills River Ingles, Sierra Nevada/Riveter, Biltmore Park, etc. Make sure to consider large capacity bike racks on the busses: These can be done for up to 7 bikes in a northshore style rack for a hitch, or in Lenzerheide Switzerland they have them permanently mounted to the back of the bus. Transit New Regional Route Walmart, Belk or old Bi Lo parking lots. To Asheville New Regional Route Retain some of uniqueness!!		·	Fathers the increase in traffic 2 We need to have all records of marriage module officiently and officiently
Transit New Regional Route Public transportation to the airport would greatly benefit our community to Asheville Transit New Regional Route YES!!!! Please provide transit to the airport and Asheville!!! Especially as we are seeing more and more tourism, it would to Asheville be great to have public transit to the airport. It would also support locals getting to the airport, and Asheville. There is no way to get there right now besides driving a personal vehicle as 280 is not safe to bike. This also helps serve those in our community that do not have the means to drive or own a car. This is so needed!!! Transit New Regional Route YES YES YES!!!! We soooooo need a public transit option to get to Asheville and vice/versa to cut down on traffic. It needs to Asheville to stop at the airport and perhaps some other key spots along the way like Mills River Ingles, Sierra Nevada/Riveter, Biltmore Park, etc. Make sure to consider large capacity bike racks on the busses: These can be done for up to 7 bikes in a northshore style rack for a hitch, or in Lenzerheide Switzerland they have them permanently mounted to the back of the bus. Transit New Regional Route Walmart, Belk or old Bi Lo parking lots. Transit New Regional Route Retain some of uniqueness!!			Fatnom the increase in traffic? we need to have all means of moving people efficiently and effectively.
Transit Recommendations New Regional Route YES!!!! Please provide transit to the airport and Asheville!!! Especially as we are seeing more and more tourism, it would to Asheville be great to have public transit to the airport. It would also support locals getting to the airport, and Asheville. There is no way to get there right now besides driving a personal vehicle as 280 is not safe to bike. This also helps serve those in our community that do not have the means to drive or own a car. This is so needed!!! Transit New Regional Route YES YES YES!!!! We soooooo need a public transit option to get to Asheville and vice/versa to cut down on traffic. It needs to Asheville to Stop at the airport and perhaps some other key spots along the way like Mills River Ingles, Sierra Nevada/Riveter, Biltmore Park, etc. Make sure to consider large capacity bike racks on the busses: These can be done for up to 7 bikes in a northshore style rack for a hitch, or in Lenzerheide Switzerland they have them permanently mounted to the back of the bus. Transit New Regional Route Walmart, Belk or old Bi Lo parking lots. to Asheville New Regional Route Recommendations New Regional Route Retain some of uniqueness!!	Recommendations	to Asheville	
Transit Recommendations New Regional Route YES!!!! Please provide transit to the airport and Asheville!!! Especially as we are seeing more and more tourism, it would to Asheville be great to have public transit to the airport. It would also support locals getting to the airport, and Asheville. There is no way to get there right now besides driving a personal vehicle as 280 is not safe to bike. This also helps serve those in our community that do not have the means to drive or own a car. This is so needed!!! Transit New Regional Route YES YES YES!!!! We soooooo need a public transit option to get to Asheville and vice/versa to cut down on traffic. It needs to Asheville to Stop at the airport and perhaps some other key spots along the way like Mills River Ingles, Sierra Nevada/Riveter, Biltmore Park, etc. Make sure to consider large capacity bike racks on the busses: These can be done for up to 7 bikes in a northshore style rack for a hitch, or in Lenzerheide Switzerland they have them permanently mounted to the back of the bus. Transit New Regional Route Walmart, Belk or old Bi Lo parking lots. to Asheville New Regional Route Recommendations New Regional Route Retain some of uniqueness!!	_		
New Regional Route YES!!!! Please provide transit to the airport and Asheville!!! Especially as we are seeing more and more tourism, it would to Asheville be great to have public transit to the airport. It would also support locals getting to the airport, and Asheville. There is no way to get there right now besides driving a personal vehicle as 280 is not safe to bike. This also helps serve those in our community that do not have the means to drive or own a car. This is so needed!!! Transit New Regional Route YES YES YES!!!! We soooooo need a public transit option to get to Asheville and vice/versa to cut down on traffic. It needs to Asheville to Asheville to stop at the airport and perhaps some other key spots along the way like Mills River Ingles, Sierra Nevada/Riveter, Biltmore Park, etc. Make sure to consider large capacity bike racks on the busses: These can be done for up to 7 bikes in a northshore style rack for a hitch, or in Lenzerheide Switzerland they have them permanently mounted to the back of the bus. Transit New Regional Route Walmart, Belk or old Bi Lo parking lots. Transit New Regional Route Retain some of uniqueness!!		_	Public transportation to the airport would greatly benefit our community
be great to have public transit to the airport. It would also support locals getting to the airport, and Asheville. There is no way to get there right now besides driving a personal vehicle as 280 is not safe to bike. This also helps serve those in our community that do not have the means to drive or own a car. This is so needed!!! Transit Recommendations New Regional Route YES YES YES!!!! We soooooo need a public transit option to get to Asheville and vice/versa to cut down on traffic. It needs to Asheville to Asheville to Asheville to Asheville to Asheville New Regional Route YES YES!!!! We soooooo need a public transit option to get to Asheville and vice/versa to cut down on traffic. It needs to Asheville to Asheville Transit New Regional Route Walmart, etc. Make sure to consider large capacity bike racks on the busses: These can be done for up to 7 bikes in a northshore style rack for a hitch, or in Lenzerheide Switzerland they have them permanently mounted to the back of the bus. Transit New Regional Route Walmart, Belk or old Bi Lo parking lots. to Asheville Transit New Regional Route Retain some of uniqueness!!	Recommendations	to Asheville	
be great to have public transit to the airport. It would also support locals getting to the airport, and Asheville. There is no way to get there right now besides driving a personal vehicle as 280 is not safe to bike. This also helps serve those in our community that do not have the means to drive or own a car. This is so needed!!! Transit Recommendations New Regional Route YES YES YES!!!! We soooooo need a public transit option to get to Asheville and vice/versa to cut down on traffic. It needs to Asheville to Asheville to Asheville to Asheville to Asheville New Regional Route YES YES!!!! We soooooo need a public transit option to get to Asheville and vice/versa to cut down on traffic. It needs to Asheville to Asheville Transit New Regional Route Walmart, etc. Make sure to consider large capacity bike racks on the busses: These can be done for up to 7 bikes in a northshore style rack for a hitch, or in Lenzerheide Switzerland they have them permanently mounted to the back of the bus. Transit New Regional Route Walmart, Belk or old Bi Lo parking lots. to Asheville Transit New Regional Route Retain some of uniqueness!!			
way to get there right now besides driving a personal vehicle as 280 is not safe to bike. This also helps serve those in our community that do not have the means to drive or own a car. This is so needed!!! Transit New Regional Route YES YES YES!!!! We soooooo need a public transit option to get to Asheville and vice/versa to cut down on traffic. It needs to Asheville to Asheville to Asheville to Asheville to Asheville to Asheville Second a hitch, or in Lenzerheide Switzerland they have them permanently mounted to the back of the bus. Transit New Regional Route Walmart, Belk or old Bi Lo parking lots. Recommendations New Regional Route Retain some of uniqueness!!	Transit		
Community that do not have the means to drive or own a car. This is so needed!!! Transit New Regional Route YES YES!!!! We soooooo need a public transit option to get to Asheville and vice/versa to cut down on traffic. It needs to stop at the airport and perhaps some other key spots along the way like Mills River Ingles, Sierra Nevada/Riveter, Biltmore Park, etc. Make sure to consider large capacity bike racks on the busses: These can be done for up to 7 bikes in a northshore style rack for a hitch, or in Lenzerheide Switzerland they have them permanently mounted to the back of the bus. Transit New Regional Route Walmart, Belk or old Bi Lo parking lots. Transit New Regional Route Retain some of uniqueness!!	Recommendations	to Asheville	be great to have public transit to the airport. It would also support locals getting to the airport, and Asheville. There is no
Transit New Regional Route YES YES YES!!!! We soooooo need a public transit option to get to Asheville and vice/versa to cut down on traffic. It needs to Asheville to Asheville to stop at the airport and perhaps some other key spots along the way like Mills River Ingles, Sierra Nevada/Riveter, Biltmore Park, etc. Make sure to consider large capacity bike racks on the busses: These can be done for up to 7 bikes in a northshore style rack for a hitch, or in Lenzerheide Switzerland they have them permanently mounted to the back of the bus. Transit New Regional Route Walmart, Belk or old Bi Lo parking lots. to Asheville Transit New Regional Route Retain some of uniqueness!!			way to get there right now besides driving a personal vehicle as 280 is not safe to bike. This also helps serve those in our
Recommendations to Asheville to stop at the airport and perhaps some other key spots along the way like Mills River Ingles, Sierra Nevada/Riveter, Biltmore Park, etc. Make sure to consider large capacity bike racks on the busses: These can be done for up to 7 bikes in a northshore style rack for a hitch, or in Lenzerheide Switzerland they have them permanently mounted to the back of the bus. Transit New Regional Route to Asheville Transit New Regional Route Retain some of uniqueness!!			community that do not have the means to drive or own a car. This is so needed!!!
Recommendations to Asheville to stop at the airport and perhaps some other key spots along the way like Mills River Ingles, Sierra Nevada/Riveter, Biltmore Park, etc. Make sure to consider large capacity bike racks on the busses: These can be done for up to 7 bikes in a northshore style rack for a hitch, or in Lenzerheide Switzerland they have them permanently mounted to the back of the bus. Transit New Regional Route to Asheville Transit New Regional Route Retain some of uniqueness!!			
Recommendations to Asheville to stop at the airport and perhaps some other key spots along the way like Mills River Ingles, Sierra Nevada/Riveter, Biltmore Park, etc. Make sure to consider large capacity bike racks on the busses: These can be done for up to 7 bikes in a northshore style rack for a hitch, or in Lenzerheide Switzerland they have them permanently mounted to the back of the bus. Transit New Regional Route to Asheville Transit New Regional Route Retain some of uniqueness!!	Transit	New Regional Route	YES YES YES!!!! We soooooo need a public transit option to get to Asheville and vice/versa to cut down on traffic. It needs
northshore style rack for a hitch, or in Lenzerheide Switzerland they have them permanently mounted to the back of the bus. Transit Recommendations New Regional Route Walmart, Belk or old Bi Lo parking lots. to Asheville Transit New Regional Route Retain some of uniqueness!!	Recommendations	to Asheville	to stop at the airport and perhaps some other key spots along the way like Mills River Ingles, Sierra Nevada/Riveter,
northshore style rack for a hitch, or in Lenzerheide Switzerland they have them permanently mounted to the back of the bus. Transit Recommendations New Regional Route Walmart, Belk or old Bi Lo parking lots. to Asheville Transit New Regional Route Retain some of uniqueness!!			
Transit New Regional Route Walmart, Belk or old Bi Lo parking lots. Recommendations to Asheville Transit New Regional Route Retain some of uniqueness!!			
Transit New Regional Route Walmart, Belk or old Bi Lo parking lots. Recommendations to Asheville Transit New Regional Route Retain some of uniqueness!!			
Recommendations to Asheville Transit New Regional Route Retain some of uniqueness!!	Transit	New Regional Route	
Transit New Regional Route Retain some of uniqueness!!			, , , , , , , , , , , , , , , , , , ,
		to Adrievine	
	Transit	New Regional Route	Retain some of uniqueness!!
ACCOMMENSAGE OF SHEVING			Total Some of an queriess.
	Recommendations	to Asheville	

Transit	New Regional Route We know the population will grow. We need easier means for workers to move easily from home to work - more work will
Recommendations	to Hendersonville be found outside the county and all affordable means need to be in place
Transit	New Regional Route I'd prefer to see a route that goes to the airport which could connect to the existing Asheville transit system (ART bus).
Recommendations	to Hendersonville
Transit	New Regional Route This would support those that work in other towns and help with traffic reduction and options. It would also support those
Recommendations	to Hendersonville that do not have vehicles.
Transit	New Regional Route YES YES YES!!!! This would allow one-way rides and runs on the Ecusta Trail, cut down on HWY 64 traffic, and encourage
Recommendations	to Hendersonville people from Hendo to use transit when visiting the forest. Dont do only 2 bike slots on the front. Put rear racks on the bus
	to hold the bikes verically by the front wheel. These can be done for up to 7 bikes in a northshore style rack for a hitch, or
	in Lenzerheide Switzerland they have them permanently mounted to the back of the bus.
Transit	New Regional Route Dollar General on US 64 - there are technically two of them.
Recommendations	to Hendersonville

Set	Item	Comment
Intersection and Bridge Recommendations	#14 - US 276 and Poplar Gap Rd Intersection	Uncertain
Intersection and Bridge Recommendations	#15 - Crab Creek Rd	not enough traffic here to be a problem. I like the alignment as it is.
Intersection and Bridge Recommendations	#16 - US 64 and NC 215 Intersection	How about some SPECIFIC RECOMMENDATIONS?
Intersection and Bridge Recommendations	#16 - US 64 and NC 215 Intersection	This intersection is inadequate as is.
Intersection and Bridge Recommendations	#16 - US 64 and NC 215 Intersection	nothing wrong with this intersection
Intersection and Bridge Recommendations	#18 - US 276, Elm Bend, Parkview Intersection	The intersection coming off Parkview or Elm Bend as a right turn onto East Main needs to be improved. The drainage culvert in that right lane needs to be redesigned.
Intersection and Bridge Recommendations	#18 - US 276, Elm Bend, Parkview Intersection	No more roundabouts!
Intersection and Bridge Recommendations	#18 - US 276, Elm Bend, Parkview Intersection	Oh my. Another roundabout. Not sure.
Intersection and Bridge Recommendations	#18 - US 276, Elm Bend, Parkview Intersection	A roundabout will be great to keep traffic moving. I wish there was a project for where E main street and 276 intersect right by Silversteen park. Its a terrible intersection and you cannot see traffic coming towards town on 276.
Intersection and Bridge Recommendations	#18 - US 276, Elm Bend, Parkview Intersection	Which properties will lose area, and what will happen to the old city wall?
Intersection and Bridge Recommendations	#18 - US 276, Elm Bend, Parkview Intersection	definitely a bottleneck. But roundabout CANNOT take as long to construct as 280/Davidson River Conn
Intersection and Bridge Recommendations	#18 - US 276, Elm Bend, Parkview Intersection	Only Elm Bend, NOT PARK VIEW!
Intersection and Bridge Recommendations	#38 - Hanna Ford Road Bridge	Not enough info included to vote intelligently.
Intersection and Bridge Recommendations	#38 - Hanna Ford Road Bridge	Uncertain
Intersection and Bridge Recommendations	#4 - Pisgah Forest Intersection	Stop with the stupid roundabouts!!!
Intersection and Bridge Recommendations	#4 - Pisgah Forest Intersection	Absolutely!!
Intersection and Bridge Recommendations	#4 - Pisgah Forest Intersection	Waiting for the much-needed round-a-bout at this location to the seasonal ease traffic flow exiting the PNF.
Intersection and Bridge Recommendations	#4 - Pisgah Forest Intersection	This should be the first priority (and should have happened well before the ridiculous roundabout up the road and addition of the cut through road).
Intersection and Bridge Recommendations	#4 - Pisgah Forest Intersection	I'm on the fence about these roundabouts
Intersection and Bridge Recommendations	#4 - Pisgah Forest Intersection	A roundabout will be great to keep traffic moving, especially during peak tourism times. Please consider cross walks in safe places (not the exits of the roundabouts) for pedestrians and bikes.
Intersection and Bridge Recommendations	#4 - Pisgah Forest Intersection	Need a right turning lane from 276 onto 64/280, exiting Pisgah Forest toward Brevard. Vehicles back up sometimes all the way to the Ranger Station because they cannot turn right until right at the existing traffic light at the intersection.
Intersection and Bridge Recommendations	#4 - Pisgah Forest Intersection	I support the roundabout completely and want to see if completed and evaluated BEFORE any widening for vehicles on 276 into the forest is considered. HOWEVER, this roundabout HAS to be constructed faster than the current roundabout on 280/Davidson River Conn. That speed is absolutely unacceptable. And careful consideration needs to be taken for cycling and pedestrian infrastructure in this intersection area.
Intersection and Bridge Recommendations	#4 - Pisgah Forest Intersection	Needs to be larger, more lanes out of forest.
Intersection and Bridge Recommendations	#43 - Merrill Lane Bridge over Little River	Not enough info included to vote intelligently.
Intersection and Bridge Recommendations	#43 - Merrill Lane Bridge over Little River	No opinion, but dont pave the road
Intersection and Bridge Recommendations	#51 - McLean Rd and Railroad Ave Intersection	So much traffic. Houses being developed along with school traffic makes this so congested.
Intersection and Bridge Recommendations	#51 - McLean Rd and Railroad Ave Intersection	There is no mention of the bike path crossing, which is a critical reason we need improved flow here.
Intersection and Bridge Recommendations	#59 - Cascade Lake Rd Bridge Intersection with US 276	Not enough info included to vote intelligently.
Intersection and Bridge Recommendations	#59 - Cascade Lake Rd Bridge Intersection with US 276	Nothing wrong with this intersection
Intersection and Bridge Recommendations	#59 - Cascade Lake Rd Bridge Intersection with US 276	its oversized.
Intersection and Bridge Recommendations	#9 - US 64 and Caldwell St Intersection	This project is needed but the goal needs to be safety for drivers, cyclists, and pedestrians. Traffic in this location moves too quickly and presents a danger for all travelers.
Intersection and Bridge Recommendations	#9 - US 64 and Caldwell St Intersection	Please no more roundabouts
Intersection and Bridge Recommendations	#9 - US 64 and Caldwell St Intersection	Perhaps it will help
Intersection and Bridge Recommendations	#9 - US 64 and Caldwell St Intersection	Why not make US 64 and Caldwell through Brevard one way streets instead? Many cities/towns have addressed congestion and gridlock by forcing single flow
Intersection and Bridge Recommendations	#9 - US 64 and Caldwell St Intersection	I dont think this is needed
Intersection and Bridge Recommendations	#9 - US 64 and Caldwell St Intersection	Keep at current number of vehicle lanes (NO bike lane) OR REROUTE TRUCK TRAFFIC via Bypass!!! Bike path should be two-three streets west of Caldwell if trucks continue.

tem Bike & Ped	Comment Thanks!
	Improving safety for bikers by creating bike lanes and multi-use pathways is vital for this areas growth. Connectivity of neighborhoods should also be a focus. I only voted no on the
	connectivity between Rosman and Brevard because I would rather focus on finishing current multi-use paths before starting new projects. need all the bike baths and sidewalks we can get to get the bikes off the roadways and on their own paths. also love the idea of a walkable town one end to the other
Bike & Ped	The roads in Transylvania County desperately need updating. We need more multiuse trails and bike lanes on our roads.
Bike & Ped	Better, more thoughtful bike and pedestrian pathways! We should be able to live up to the standard of 20 year old paths like the Silver Comet with out this much trouble.
	Easy public access - via bike, walking - are essential for a viable community. Any improvements to get more people outside to walk and/or ride bikes is the key. Look forward provides
	more input as we work together to make our community accessible to everyone I'd like to hear feedback on the feasability of multi use vs individual bike, ped, etc. One would think that a multi use might make better sense going out of towns since lower traffi
	and individual closer in town so there is distinction. The more bike-able and walk-able Brevard is, the better for everyone.
Bike & Ped	Thanks for all the great work so far
Bike & Ped	Same as w/highway projects Not enough detail in this survey to make intelligent choices about what to be for or against
Bike & Ped	Please make more pedestrian infrastructure and less car
	There needs to be a lit crosswalk across 64 at Brevard Academy. The installation of that school without mandatory sidewalks & crosswalks was an oversight. The people living acros
	the road in the neighborhood should be able to walk their children to school with confidence and in safety. Thanks for soliciting public input. We definitely need safer alternatives for cyclists and pedestrians in TC. Request you also look at the timing of the lights and pedestrian walk sign:
	downtown Brevard. Please keep upgrading bike ped infrastructure as road and utility projects happen. It's so important to creating well rounded transportation choices in town.
Bike & Ped	Please make Brevard be and look smarter! Having bike lanes and sidewalks is such a no brainer to be a progressive outdoor active healthy town!!!!!
	Tourists like to bike, and tourists like to walk let's make as easy as possible for them to come visit and have a good time.
	These greenways and sidewalks will also benefit those of us who walk and bike to work, school, for fun, and fire exercise.
	Good for us, and good for our tourists:)
Bike & Ped	Thank you for collecting input!
Bike & Ped	Sidewalk on Neely Road is desperately needed. Current conditions are unsafe for autos, bikes and pedestrians
	I found this survey very difficult to use. The prompts for the projects to be very misleading. For example I could not at first glance figure out what my vote meant for "Do you find troute suitable for Transylvania County?" If i supported the location but not the plan, I did not know how to answer. Additionally, I think it would help to have pictures of the area question, rather than generic stock photos. I know the area and at times I didn't quite understand what we were talking about
	Multiuse path would be great on Neely Road, but sidewalk is neecessary at a minimum.
	electric bikes should not be allowed on the bike paths. they go too fast and frighten other peds. alsothe bike path has dangerous road crossings. need to slow down the main rother peds. also heed to slow down the main rother peds have right-of-way. especially by CookOut, Lowes, and Habitat Restore. also need to connect the bike pat Ingles area.
	Anxious to see the Ecusta Trail completed to Hendersonville.
Bike & Ped	A sidewalk is SO needed near McLean and Fisher road!!!! So many kids walking to school!
Bike & Ped	Thank you for allowing our input!
	I'm very encouraged by the ideas in this document, but I really want to see them come to fruition. I am disappointed that I do not see much mention of sidewalks on Morris Road, where I live. This would have a tremendous increase in pedestrian efficiency if it were included. I want to reiterate again though that paving Davidson River Road/Fish Hatchery shows the an option.
	If there is an option to include multimodal transportation in the plans, always say yes. Car free options are important for all humans but specifically the most vulnerable populatio who often can't afford cars. We definitely need a safe carfree way for humans to travel to and from Rosman and to and from the national forest as well as within the forest. The splimits in Pisgah are ridiculous so offering a safe bicycle pathway into the most cycled parts are incredibly important for all users.
Bike & Ped	The more options for cyclists and pedestrians, the better. We need safer options that minimize conflict with vehicles and supports the active lifestyle that brings people to the area
Bike & Ped	Improved bike and pedestrian access is very important
	Please include multimodal infrastructure in every project possible.
Highway	Be ready for an influx of visitors when the Ecusta Trail opens. There will be a need to distribute visitors away from the trailheads Brevard work is important, but more attention to shoulder community transportation and infrastructure work is needed!
	Not on any maps is the 12,more or less, mile stretch from the Jackson County line to Rosman which affords no passing zones, mandatory pull offs etc. if you are traveling east tow Brevard.
Highway	thank you for providing opportunity for community input Good tool - easy and informative - thank you for asking for our input. Feel like I am now part of the future.
	Public transport is needed to Lake Toxawayand Balsam Grove. add all the bike lanes!
· ·	Please use money wisely and don't take on a variety of projects unless you have the people power to get them done in a reasonable time. Thank you for asking for our input
Highway	Physics comes into play in this. the more volume, the more pressure. Some of these plans are only superficial fixes. A bypass from the Henderson County side of 280 over across 64 East and on toward US 64 west around the south side of Brevard is needed. This eliminates the growing cluster that is Brevard.
lighway	Many of these proposals have no detail associated w/them that the survey respondent can access easily to check YES or NO. This appears to be another exercise in "requirement checking" disguised as useful public input.
Highway	Public transit and ride-sharing will help locals and hopefully bring more service workers to our understaffed restaurants and hospitality I am eager for there to be more bicycle lanes in the county for residents to use for their commute to work and shopping and for recreation.
Highway	The lumberyard area streets and sidwalks need major repair. This is a busy area for tourist and locals and the sidewalks are unwalkable. The only area that us taken care if is near depot which is rarely used.
lighway	I found this survey really challenging to take. It took me a solid hour. I also wish that there had been a way for me to rank these projects by priority. We live in a rural county and at these proposals have merit and are necessary for sustaining the community. It was really hard to convey which I saw as most important, while not discounting the ones that were important in my eyes BUT still necessary. I think this survey needs some work so more citizens participate
lighway	Neely Road improvements should be a high priority. It is a very dangerous situation. Recent lowering of speed limit was a very small first step, though most drivers ignore it. There have been multiple accidents at intersection with Bungalow Way in just the last few months. Thank you for asking for public input!
lighway	TC needs to join the 21st century and get the funding. Like so much of Western North Carolina. Travel mid-state and east and see the money being spent on necessary infrastruct improvements. It's a not-funny joke out here what isn't still being done.
Highway	Non driving transportation options are essential for CORRECT growth and also safety! The safer bicycle and pedestrian infrastructure we provide the safe locals will feel and the greater tourism dollars will benefit small local business in brevard
Highway Highway	Thank you for seeking our input! I would love to see more sidewalks and bike lanes. Let's make this area safer for families, cyclist, and those trying to be outdoors NOT utilizing an automobile!
Highway	Overall I am encouraged by a lot of these projects but I really do NOT want to see our idyllic county taken over by wider, straighter roads. More impervious surface area/wide land means more runoff, more heat, faster cars. The daylighting & sightline work NCDOT has done is terribly ugly. In roads where shoulders are going to be constructed, they are just "shoulders"they should be designated bike lanes if they must exist. Go all-in on getting people OUT of cars, then consider updating roads.
	great survey